

Town of Surfside Special Town Commission Meeting Quasi-Judicial Hearing AGENDA November 10, 2016 5 p.m.

Town Hall Commission Chambers - 9293 Harding Ave, 2nd Floor Surfside, FL 33154

1. Opening

- A. Call to Order
- **B.** Roll Call of Members
- C. Pledge of Allegiance

2. Quasi-Judicial Hearings

Please be advised that the following items on the Agenda are Quasi-Judicial in nature. If you wish to object or comment upon an item, please complete a Public Speaker's Card indicating the agenda item number on which you would like to comment. You must be sworn before addressing the Town Commission and you may be subject to cross-examination. If you refuse to submit to cross-examination, the Town Commission will not consider your comments in its final deliberation. Please also disclose any Ex-Parte communications you may have had with any members of the Town Commission. Town Commission members must also do the same.

A. ASRR Suzer 8955 LLC – 8955 Collins Avenue, 8926 Collins Avenue and 8943 Harding Avenue – Guillermo Olmedillo, Town Manager

A RESOLUTION OF THE TOWN COMMISSION OF THE TOWN OF SURFSIDE, FLORIDA, APPROVING A SITE PLAN APPLICATION, PURSUANT TO SECTION 90-41 ET SEQ. OF THE ZONING CODE TO PERMIT THE DEVELOPMENT OF PROPERTY LOCATED ON THE EAST AND WEST SIDES OF COLLINS AVENUE WITH THE ADDRESSES OF 8955 COLLINS AVENUE AND 8926 COLLINS AVENUE AND 8943 HARDING AVENUE FOR 16 CONDOMINIUM UNITS AND A PARKING STRUCTURE AND RECREATIONAL AMENITIES WITH CONDITIONS OF APPROVAL; PROVIDING FOR A SEVERABILITY CLAUSE AND PROVIDING FOR AN EFFECTIVE DATE.

B. Caton Realty Holdings, LLC - 9300 - 9380 Collins Avenue - Guillermo Olmedillo, Town Manager

A RESOLUTION OF THE TOWN COMMISSION OF THE TOWN OF SURFSIDE, FLORIDA, APPROVING A SITE PLAN TO PERMIT THE DEVELOPMENT OF PROPERTY LOCATED ON THE WEST SIDE OF COLLINS AVENUE BETWEEN 93RD STREET AND 94TH STREET WITH THE ADDRESSES OF 9300-9380 COLLINS AVENUE FOR 68 TOWNHOUSE UNITS WITH CONDITIONS OF APPROVAL; PROVIDING FOR A SEVERABILITY CLAUSE AND PROVIDING FOR AN EFFECTIVE DATE.

3. Adjournment

Respectfully submitted,

Guillermo Olmedillo

Town Manager

THIS MEETING IS OPEN TO THE PUBLIC. IN ACCORDANCE WITH THE AMERICANS WITH DISABILITIES ACT OF 1990, ALL PERSONS ARE DISABLED; WHO NEED SPECIAL ACCOMMODATIONS TO PARTICIPATE IN THIS MEETING BECAUSE OF THAT DISABILITY SHOULD CONTACT THE OFFICE OF THE TOWN CLERK AT 305-861-4863 EXT. 226 NO LATER THAN FOUR DAYS PRIOR TO SUCH PROCEEDING.

IN ACCORDANCE WITH THE PROVISIONS OF SECTION 286.0105, FLORIDA STATUTES, ANYONE WISHING TO APPEAL ANY DECISION MADE BY THE TOWN OF SURFSIDE COMMISSION, WITH RESPECT TO ANY MATTER CONSIDERED AT THIS MEETING OR HEARING, WILL NEED A RECORD OF THE PROCEEDINGS AND FOR SUCH PURPOSE, MAY NEED TO ENSURE THAT A VERBATIM RECORD OF THE PROCEEDINGS IS MADE WHICH RECORD SHALL INCLUDE THE TESTIMONY AND EVIDENCE UPON WHICH THE APPEAL IS TO BE BASED.

AGENDA ITEMS MAY BE VIEWED AT THE OFFICE OF THE TOWN CLERK, TOWN OF SURFSIDE TOWN HALL, 9293 HARDING AVENUE. ANYONE WISHING TO OBTAIN A COPY OF ANY AGENDA ITEM SHOULD CONTACT THE TOWN CLERK AT 305-861-4863. A COMPLETE AGENDA PACKET IS ALSO AVAILABLE ON THE TOWN WEBSITE AT www.townofsurfsidefl.gov

TWO OR MORE MEMBERS OF OTHER TOWN BOARDS MAY ATTEND THIS MEETING.

THESE MEETINGS MAY BE CONDUCTED BY MEANS OF OR IN CONJUNCTION WITH COMMUNICATIONS MEDIA TECHNOLOGY, SPECIFICALLY, A TELEPHONE CONFERENCE CALL. THE LOCATION 9293 HARDING AVENUE, SURFSIDE, FL 33154, WHICH IS OPEN TO THE PUBLIC, SHALL SERVE AS AN ACCESS POINT FOR SUCH COMMUNICATION.



Town of Surfside Commission Communication

Agenda Date: November 10, 2016

Subject: 8955 Collins Avenue

From: Guillermo Olmedillo, Town Manager

Sarah Sinatra Gould, AICP, Town Planner

Table of Contents:

1. Development Impact Committee

- 2. Application and Letter of Intent
- 3. Valet Operations Analysis
- 4. Voluntary Proffer
- 5. Resolution
- 6. Site Plan Package

REQUEST:

Carter McDowell, Esq. of Bilzin, Sumberg, counsel for the owner, Asrr Suzer, 8955 LLC. is proposing a site plan to develop a 12 story tower located at 8955 Collins Avenue. The proposed condominium building will include 16 units comprised 3, 4, 5 and 6 bedrooms. The project includes residential units on the east side of Collins Avenue and a parking structure with a tennis court on the west side of Collins Avenue located at 8926 Collins Avenue with a driveway on 8943 Harding Avenue.

The initial site plan application was submitted on May 31, 2016. Staff confirmed that the package was complete and scheduled a Development Review Group (DRG) meeting for June 20, 2016. The purpose of this meeting is for Town staff to indicate to the applicant where the project, as presented, fails to meet code requirements and may present negative impacts to the rest of the surrounding properties. Members of DRG include Planning, Engineering, Landscape Architecture, Survey, Traffic Engineering, Police, Town Administration and Building. 65 comments were provided to the applicant at this meeting. The applicant then revised the site plan and resubmitted a package on July 11, 2016 and a second DRG meeting was held on July 25, 2016.

The Development Impact Committee (DIC) consisting of the Town Manager, Town Attorney's Office, Town Planner, Building Official, Police Captain, Landscape Reviewer, Public Works Director, TEDACS Director and Parks and Recreation Director met in publicly advertised,

televised session on September 1, 2016 to discuss this application. The applicant proffered \$160,000 to the Town to offset impacts from the project, which equates to \$10,000 per unit. The fee is based on their analysis of other Miami-Dade jurisdictions impact fees, which would have resulted in less funding.

The total gross acreage of the site is 1.35 acres, which would permit 130 units. The code requires a 15% reduction in density for aggregated properties, meaning, if a property is split between more than one site and the owner wants the benefit of amalgamating that property, the property will be subject to a 15% overall density reduction. This results in the permitted density of 110 units, due to the properties on the west being aggregated. The applicant is demolishing 58 existing units and replace these units with 16 condominium units. The prior site's 58 units were mostly 1 and 2 bedroom units and the proposed condominium includes 57 bedrooms. This is a decrease of 42 units from the existing conditions. The proposed application results in 150,812 square feet of construction, compared to the pre-demolition building area of 38,938 square feet.

The Design Review Board heard the application at their October 27, 2016 meeting. The Board unanimously recommended approval to the Planning and Zoning Board with one additional condition, which is to limit the hours of operation on the tennis court to no later than 9pm. The Planning and Zoning Board unanimously recommended approval of that recommendation to the Town Commission.

STAFF RECOMMENDATION

Recommendation: The application meets the code requirements, and the design has addressed all technical concerns discussed during the DRG and DIC meetings. Staff recommends approval of the site plan application subject to the acceptance of the Development Conditions.

Budget Impact: The applicant is proposing a \$160,000 voluntary proffer to mitigate off-site impacts resulting from the project.

Growth Impact: The property has a maximum density permitted of 110 units. The project includes 16 new condominium units, replacing 58 units. The existing site has 58 units made up of primarily one and two bedroom units and the proposed has 57 bedrooms. The project includes 42 less units than the existing conditions to offset the impacts of growth and number of bedrooms in the proposed site plan is slightly less than the existing.

Staff Impact: The applicant has funded the review through the cost recovery process and the building permit review will be funded through the building permit fees.

SallHoll	
Sarah Sinatra Gould, AICP, Town Planner	Guillermo Olmedillo, Town Manager

SITE PLAN INFORMATION:

Address	8955 Collins Avenue	
General Location	East and west side of Collins Avenue, south of 90th Street	
Property Size	East Parcel: .80 gross acres	
	West Parcel: .55 gross acres	
Zoning District	East Parcel: H120	
	West Parcel: H40	
Adjacent Zoning Districts	East Parcel: H120 to the north and south, H40 to the west	
	West Parcel: H40 & H30 to the north, H40 & H30 to the south, H30C and H30B to the west, and H120 to the east	
Future Land Use	East Parcel: High Density Residential/Tourist	
	West Parcels: Moderate High Density Residential	
Density Permitted	East Parcel: 109 units per acre	
	West Parcel: 79 units per acre	
	Total: 130 X 15% reduction = 110 units permitted	
Number of units proposed	East Parcel: 16 dwelling units	
	West Parcel: 0 dwelling units	
	TOTAL: 16 units proposed	
Number of parking spaces	East Parcel: 0 spaces	
	West Parcel:53 spaces	
	TOTAL Provided: 49 spaces	
	TOTAL Required: 34 spaces	

ZONING CODE, APPLICABLE REQUIREMENTS

Sec. 90.42

000.30.42			
Minimum Unit Sizes	Minimum Required	Proposed	
One-bedroom	800 square feet	N/A – none provided	

Two-bedroom	950 square feet	N/A – none provided
Three-bedroom	1150 square feet	3,153 square feet
Four- six bedrooms	N/A	7,100 square feet

Sec. 90.43

Maximum Building Heights	Maximum Required	Proposed
H120	120 feet maximum	120 feet
H40	40 feet maximum	35 feet
H30C	30 feet max	0 feet - No vertical structure is proposed on the H30C property, only a parking ramp.

Sec. 90.44

Modification of Height	Maximum F	Permitted	Proposed	Must be of high architectural quality integral to the design of the building
H120	20ft	30% of roof area	20 feet	
H40	12 ft.	10% of roof area	12 feet	The mechanical equipment, rooftop decks and parapet walls meet these criteria.
H30C	3 feet	10% of roof area	0 feet	

Sec. 90.45(b)

Setbacks	Minimum Required		Proposed
	Front (Collins Avenue)	40 ft	40 ft
H120	Rear (Beach)	30ft	141 ft
	Setback from platted bulkhead line	20 ft	21 ft
	Side	10 ft	10 ft
H40	Front (Collins Avenue)	20 ft	20 ft
1110	Side	10ft	10 ft
	Rear	10 ft	10 ft
H30C	Front (Harding Avenue)	20 ft	20 ft

Side	10 ft	10 ft
Rear	N/A	

Sec. 90.47

Yards generally, allowable projections	Required	Proposed
H120 - Projections of balconies features into required yards	Maximum 8 feet for front, secondary and rear and 5 feet for interior side	6 foot 9 inch front encroachment and 3 foot 8 inch side encroachment
H30C & H40 – Projection of open, unenclosed building entrance porches, platforms, stairs or paved terraces,	Maximum 6 feet and the encroachments shall not provide less than a 24-inch setback to the property line.	No encroachments proposed.

Sec. 90.47.8

Cantilevered Canopy	Required	Proposed
	Must be completely supported (cantilevered) from the main structure	Supported (cantilevered) from main structure.
Cantilevered canopy	Minimum 65% transparent	Canopy is more than 65% transparent
will be permitted in the required front yard, subject to the following	Maximum frontage of 30 feet in width	30 feet proposed
	Maximum 20 foot extension into front setback	Extends 18 feet, 6 inches into setback
	Shall not extend into any side setback area	Does not extend into side setback area

Sec. 90.49

Lot Standards	Required	Proposed
		East Parcel: 100 ft
Minimum Lot width	50 feet	West Parcel fronting Collins: 150 ft
		West Parcel fronting Harding: 50 ft
Minimum Pervious	200/	East Parcel: 27%
area	20%	West Parcel: 26%

Sec. 90-49.4. - Structured parking garages.

	Required	Proposed
	For every 50 feet of a building wall in any direction, there shall be a three-foot minimum change in wall plane.	North/South elevation= 50' with 15' change in wall plane West elevation= 38'-4" with 15' change in wall plane
	For every 100 feet of a building wall parallel to the public right of way, there shall be a minimum ten-foot wide and minimum three-foot deep separation of wall plane	Minimum ten-foot wide and minimum three-foot deep separation of wall plane.
Overall form	Façade treatments fronting a public right-of-way shall provide architectural treatments consistent with and compatible to those across the public right-of-way or abutting properties and consistent with immediate buildings.	Façade treatments fronting a public right-of-way will have architectural treatments consistent with and compatible to those across the public right-of-way or abutting properties and consistent with immediate buildings
	For the first ten feet of height along all blank walls, a minimum of 80 percent landscape coverage, such as a vine or hedges, shall be installed and maintained.	80 percent landscape coverage for first 10 feet
	For façades above the first ten feet, a minimum of 50 percent landscape coverage, such as vines or planters, shall be installed and maintained.	50 percent landscape above first 10 feet
	All vegetative coverage shall be maintained and watered appropriately to sustain health and coverage indefinitely without adverse impact to the structure.	All vegetative coverage will be maintained and be watered appropriately to sustain health and coverage indefinitely without adverse impact to the structure
	Service areas and mechanical equipment associated with a primary use are permitted.	Mechanical equipment room proposed in parking structure
Ground floor level façade	Façades shall not provide wall openings greater than eight feet in any direction, except for ingress and egress purposes. All wall openings, except for ingress and egress purposes, shall be separated by a minimum five-foot wide wall.	All openings are for ingress/egress use only

Sec. 90.50.1(2)

Architecture	Required	Proposed
Aiomiculuic	rrequired	i i oposeu
All elevations for new structures and multistory additions (additions greater than fifteen (15) feet in height)	Minimum of 10% wall openings including windows, doors or transitional spaces defined by porches, porticoes or colonnades.	East and west buildings both meet or exceed 10% wall openings
Roof materials are limited as follows:	 a. Clay Tile; or b. White concrete tile; or c. Solid color cement tile which color is impregnated with the same color intensity throughout, provided said color if granted approval by the Design Review Board; d. Architecturally embellished metal if granted approval by the Design Review Board; or e. Other Florida Building Code approved roof material(s) if granted approval by the Design Review Board. 	Roof deck of east building will be a private roof terrace for the penthouse and will consist of a pool. The west building will include a tennis court on the roof.

Sec. 90.50.2 (3)

3ec. 90.30.2 (3)		
Roof Deck Provisions	Required	Proposed
		E00/
	a. Maximum 70% of the aggregate roof area;	50%
Roof Decks are limited to	b. Shall not exceed the maximum roof height required by any abutting property's zoning designation;	120 feet
	c. Minimum setback of 10 feet from the roofline on all sides	10 feet

Sec. 90.61.1

Paving in front and rear yards in H40 Districts	Required	Proposed
Front setbacks, amount that may be paved with any type of material that is not readily permeable by rainwater and groundwater.	Maximum 50% paved	24% paved
Front Yard Landscaping	Minimum 30%	Approximately 76%
Rear Yard Landscaping	Minimum 20%	24%

Sec. 90.67.2

	Required	Proposed
Underground utilities	All utilities including telephone, cable, and electrical systems shall be installed underground.	The lines will be installed underground and have developed their landscaping plans accordingly.

Sec. 90.77(c)

	Minimum Required	Proposed
Off-Street Parking		East Parcel: 0
	34 Spaces	West Parcel: 49
		TOTAL: 49

Sec. 90.83

Off-Street Loading	Minimum Required	Proposed
Multifamily, 20,000-100,000 sq ft	The gross leasable area is less than 100,000, therefore 1 loading space is required	1 space on site

Sec. 90.91

Vegetative Provisions	Minimum Required	Proposed
Xeriscape in pervious area	50%	87%

Sec. 90.91.2

Buffers	
Landscape buffer adjacent to streets and abutting properties	Application meets or exceeds all requirements.

Sec. 90.93

Open Space	
Landscaping along all buildings and structures, shrubs and trees required in open space	Application meets or exceeds all requirements.

DEVELOPMENT IMPACT COMMITTEE REPORT

DEVELOPMENT IMPACT COMMITTEE MEETING

The Development Impact Committee (DIC)* met on September 1, 2016 to discuss the application for the 8955 Collins Avenue ("the Project"). The DIC meeting was attended by the following:

Staff Attendees: Guillermo Olmedillo, Town Manager

Joe Kroll, Public Works Director Linda Miller, Town Attorney

Jane Graham, Assistant Town Attorney Nancy Stroud, Consulting Attorney Sarah Sinatra Gould, Town Planner Bill Tesauro, Landscape Reviewer

Chief Allen, Police

Ross Prieto, Building Official

Applicant Attendees:

Nathan Feldman, Owner's Representative Carter McDowell, Attorney, Bilzin Sumberg Carly Grimm, Attorney, Bilzin Sumberg Matt Picard, Architect, Kobi Karp Kemal Muskara, Architect, Kobi Karp Walter Lugo, Engineer, Ocean Engineering Laura Rogers, Landscape Architect, Enea Carolina Monterio, Landscape Architect, Enea

Citizen Attendees (who signed in): None

*NOTE: The DIC meetings are televised on the Town's Channel 77 and are well on the Town's website and posted on Town Hall.

The following were discussed:

- 1. The applicant shall provide an easement for the use of the hardpack.
- 2. The valets must go around the block rather than attempting to cross Collins from the garage exit on the west side of the property directly to the east side of Collins.

The applicant proposed a \$160,000 contribution to the Town.

APPLICATION AND LETTER OF INTENT



Carter N. McDowell
Tel 305-350-2355
Fax 305-351-2239
cmcdowell@bilzin.com

May 27, 2016

Sarah Sinatra Town Planner Town of Surfside 9293 Harding Avenue Surfside, FL 33154

Re: <u>Letter of Intent for Site Plan Approval for Property Located at 8955 Collins</u>
Avenue, Surfside, Florida

Dear Ms. Sinatra:

This firm represents ASRR Suzer 8955 LLC, the applicant ("Applicant') and owner of the property located at approximately 8955 Collins Avenue in the Town Surfside (the "Property"), more particularly described in Exhibit "A" attached hereto. The Applicant respectfully requests site plan approval for a proposed residential condominium to be located on the Property (the "Project').

The Project consists of two corresponding structures to the east and west of Collins Avenue. The 12-story, 104,515 square-foot structure to the east will contain 16 residential units and associated amenities. This structure will replace an existing condominium with approximately 40 residential units, greatly reducing the density and traffic generation of the site. The Project's 63 parking spaces will be provided in the four-story, 48,162 square-foot west structure along with recreational uses and related facilities.

Thoughtfully designed by Citterio-Viel & Partners and Kobi Karp Architecture and Interior Design, the Project's massing is articulated with a series of terraces, creating beautiful outdoor spaces while allowing the building to step back from neighboring structures. The use of prestigious materials, natural stone, bronze-colored finishes, and glass respects the historical context of Surfside while offering contemporary structures that will enhance the aesthetic value of the surrounding Collins Avenue corridor.

The Applicant is not aware of any variances or additional zoning approvals necessary for this Project. Based on the foregoing, the Applicant respectfully requests site plan approval from the Town of Surfside. Please do not hesitate to contact me should you have any questions or need additional information.

Cerly Amin

Carter N McDowel

CNM:BSBPA



DRB Meeting	/ 20
Application / Plans Due	/ 20

TOWN OF SURFSIDE MULTI-FAMILY AND NON-RESIDENTIAL SITE-PLAN APPLICATION

A complete submittal includes all items on the "Multifamily and Non-Residential Site-Plan Application Submission Checklist" document as well as completing this application in full. The owner and agent must sign the application with the appropriate supplemental documentation attached. Please print legibly in ink or type on this application form.

PROJECT INFORMATIO	<u> </u>
OWNER'S NAME	ASRR SUZER 8955 LIC
PHONE / FAX	917-902-6876
AGENT'S NAME	Husein Sonara
ADDRESS	201 Madison Avenue, 27m PI, New York, NY 10016
PHONE / FAX	212-971-011
PROPERTY ADDRESS	8955 Collins Avenue, surfside, FL 33154
ZONING CATEGORY	H120, H40, and H30C
DESCRIPTION OF PROPOSED WORK	Applicant is seeking site plan approval for a
The state of the s	residential condominium.
INTERNAL USE ONLY	
Date Submitted	Project Number
Report Completed	Date
Fee Paid	\$
ZONING STANDARDS	Required Provided
Plot Size	Multiple zoning designations included
Setbacks (F/R/S)	in project site-Please refer to plans
Lot Coverage	for zoning data.
Height /	
Pervious Area	
	5/4/16
SIGNATURE OF OWNER	DATE SIGNATURE OF AGENT DATE
MIA	Town of Surfside – Multi-Family and Non-Residential Site Plan Application



TOWN OF SURFSIDE MULTI-FAMILY AND NON-RESIDENTIAL SITE-PLAN APPLICATION PLANNING AND ZONING BOARD Rules and Procedures (June 2002)

The Planning and Zoning Board shall generally meet the last Thursday of each month at 7:00 pm. at Town Hall.

Plans and completed applications (including all supporting documentation) must be submitted to the Building Department at least 21 days prior to the meeting, with the payment of applicable fees (example: \$200.00 for Plan Review for Zoning), at which time they will be considered. Incomplete plans and applications will not be processed.

The applicant or duly authorized agent (per ownership affidavit) must be present at the meeting. If there are no applications for consideration by the Planning and Zoning Board, the monthly meeting may be cancelled at the discretion of the Chairman of the Board.

Please advise the name of the Represent	tative who will attend the hearing on be	half of this application:
Alex Sapir	5/4/16	
NAME OF REPRESENTATIVE	DATE	

OWNER AFFIDAVIT FOR CORPORATION OR PARTNERSHIP

STATE OF NEW OF NEW COUNTY OF NEW COUNTY	
being duly sworn, depose of ASRR Suzer 8955 LLC, a Delaware L Owner of the property located at 8955 Collins Ave, more particularly describes and Price & Axelrod LLP has been authorized by such entity to file this application and all sketches, data and other supplementary matter application are true and correct to the best of our knowledge and belief. We completed and accurate before a hearing can be advertised. I also hereby at the subject property for the purpose of posting a NOTICE OF PUBLIC HEARING and Lake the responsibility of remaining this paties of the state of the section of the subject property for the purpose of posting a NOTICE OF PUBLIC HEARING and Lake the responsibility of remaining this paties of the state of the section of the subject property for the purpose of posting a NOTICE OF PUBLIC HEARING and the state of the subject property for the purpose of posting a NOTICE OF PUBLIC HEARING and the subject property for the purpose of posting a NOTICE OF PUBLIC HEARING and the subject property for the purpose of posting a NOTICE OF PUBLIC HEARING and the subject property for the purpose of posting a NOTICE OF PUBLIC HEARING and the subject property for the purpose of posting a NOTICE OF PUBLIC HEARING and the subject property for the purpose of posting a NOTICE OF PUBLIC HEARING and the subject property for the purpose of posting a NOTICE OF PUBLIC HEARING and the subject property for the purpose of posting and the subject property for the purpose of posting and the subject property for the purpose of posting and the subject property for the purpose of posting and the subject property for the purpose of posting and the subject property for the purpose of posting and the subject property for the purpose of posting and the subject property for the purpose of posting and the subject property for the purpose of posting and the subject property for the purpose of posting and the subject property for the purpose of posting and the subject property for the purpose of posting and the subject property for th	ped on Exhibit A and Bilzin Sumberg application with the Town of Surfside, er attached to and made a part of the understand this application must be uthorize the Town of Surfside to enter
and I take the responsibility of removing this notice after the date of hearing.	
Swam to and subscribed before we did to a 1 10 to a 11 a m	SIGNATURE
Sworn to and subscribed before me this \(\frac{1}{2} \) day of \(\frac{100}{2} \), 20\(\frac{1}{2} \). The fobefore me by \(\frac{1}{2} \) \(\frac{1}{2} \) \(\frac{1}{2} \), who has produced \(\frac{1}{2} \) known to me and who did/did not take an oath.	regular instrument was acknowledged as identification and/or is personally
NOTARY SEAL OR STAMP Patricia M. Lemanski NOTARY PUBLIC STATE OF NEW YORK Registration No. 01LE6113145	NOTARY RUBLIC
My Commission Expires: Qualified in New York County Commission Expires July 19, 20 Commission Expires	PRINT NAME

Owner Affidavit: Survey

STATE OF		
COUNTY O	F NEW	YORK

I, Alex Sapir, being duly sworn, depose and say that I am an Officer of ASRR Suzer 8955 LLC, a Delaware Limited Liability Company, which is the Owner of the property located at 8955 Collins Avenue, 8926 Harding Avenue and 8943 Harding Avenue, in the Town of Surfside, Florida, 33154 (collectively, the "Property"), more particularly described in Exhibit "A", and that no changes to said Property have occurred since the completion of the attached survey, prepared by Fortin, Leavy, Skiles, Inc, dated 12/20/15 4 40000, that would affect the accuracy of or information contained in said survey.

ASRR Suzer 8955 LLC a Delaware Limited Liability Company

By: Alex Sapir Title: **Offic**er

Sworn to and subscribed before me this 25 day of May, 2016. The foregoing instrument was acknowledged before me by Alex Sapir, Officer of ASRR Suzer 8955 LLC, a Delaware Limited Liability Company, who has produced Drivers (ichnse) as identification and/or is personally known to me and who did/did not take an oath.

NOTARY SEAL OR STAMP

NOTARY PUBLIC

JAMIE SHOSHANA NEMATZADEH

PRINT NAME

VALET OPERATIONS ANALYSIS



Memorandum

To: Eric Czerniejewski, P.E., ENV SP

Town of Surfside

From: Adrian K. Dabkowski, P.E., PTOE

Cory D. Dorman, E.I.

Date: August 4, 2016

Subject: 8955 Collins Avenue Valet Operations Analysis

Kimley-Horn and Associates, Inc. has prepared a valet operations analysis for the proposed redevelopment located at 8955 Collins Avenue. Currently, the site proposed for redevelopment is occupied by 56 condominium units including 40 units as part of the Winter Garden Condominiums, 14 units at 8926 Collins Avenue, and 2 units at 8943 Harding Avenue. The redevelopment proposes a reduction of 40 condominium units for a total redevelopment program of 16 condominium units. Please note that the surface parking lot directly across Collins Avenue from 8955 Collins Avenue will be redeveloped to serve as a parking garage for the 8955 Collins Avenue redevelopment. The surface parking lot currently serves the existing 8955 Collins Avenue development. A site plan is included in Attachment A. The following sections summarize our analysis.

VALET SERVICE AND OPERATIONS

The 8955 Collins Avenue redevelopment will be served by one (1) porte-cochere for resident/guest valet drop-off and pick-up. The porte-cochere is located along the east side of Collins Avenue at the main entrance of the redevelopment with a storage capacity of three (3) vehicle spaces. A by-pass lane will also be provided. Please note that a loading zone is provided within the by-pass lane. It is expected that the by-pass lane may be blocked intermittently for deliveries throughout the day. However, it is expected that deliveries will occur at off-peak times and not affect peak hour valet operations.

Self-parking is provided on-site at the existing development and will be provided as part of the proposed redevelopment. Therefore, it was assumed that 10.0 percent (10.0%) of the redevelopment's residents will self-park. All remaining passenger (residents and guests) vehicles, with the exception of taxis/shared-rides arriving to the redevelopment will be valet parked at the proposed parking garage located directly across Collins Avenue from 8955 Collins Avenue. Figure 2 contained in Attachment A, provides a graphic illustration of the proposed valet routes to and from the parking garage. Please note that the proposed valet drop-off route will direct vehicles north on Collins Avenue, west on 91 st Street, and south on Harding Avenue to the proposed parking garage. The proposed valet pick-up route will direct vehicles north on Collins Avenue, west on 90 th Street, south on Harding Avenue, east on 89 th Street, and north on Collins Avenue. These proposed valet routes are expected to minimize weaving along northbound Collins Avenue.



TRIP GENERATION

A trip generation analysis was conducted using the Institute of Transportation Engineers' (ITE) *Trip Generation Manual*, 9th Edition for the proposed redevelopment plan. The analysis utilized ITE Land Use Code (LUC) 230 (Residential Condominium/Townhouse) for the existing and proposed condominium units.

Trip generation rates were examined for the weekday A.M. peak hour (one hour between 7:00 A.M. and 9:00 A.M.), weekday P.M. peak hour (one hour between 4:00 P.M. and 6:00 P.M.), weekday P.M. peak hour of generator, and weekend peak hour of generator. A 42.6 percent (42.6%) taxi/shared-ride trip reduction factor was determined based on data collected for the Cadillac Hotel in Miami Beach. The Cadillac Hotel includes hotel and restaurant land uses. As the proposed redevelopment consists of residential uses only, a 10 percent (10%) taxi/shared-ride trip reduction factor was applied to the proposed trip generation. Detailed data is contained in Attachment B. Additionally, a 10 percent (10%) self-park reduction factor was applied to the proposed trip generation to account for the arriving residents who will not valet park. The trip generation calculations indicate that the proposed redevelopment will generate 10 valet trips during the weekday A.M. peak hour and 11 valet trips during the weekday P.M. peak hour. The valet analysis was prepared for the highest demand trip generation condition and typical demand trip generation condition.

Highest Demand Condition

A highest demand condition was examined for the redevelopment which is assumed to be equal to the highest trip generation scenario. The porte-cochere located along the east side of Collins Avenue is expected to generate 11 valet trips of which 7 enter the site and 4 exit the site during the weekday P.M. peak hour. Detailed trip generation calculations are included in Attachment B.

Typical Demand Condition

An average demand condition was also examined which is assumed to be equal to 25 percent (25%) of the highest demand scenario which accounts for more typical traffic conditions outside of the highest demand condition. The porte-cochere located along the east side of Collins Avenue is expected to generate three (3) valet trips of which two (2) enter the site and one (1) exits the site during the weekday P.M. peak hour. Detailed trip generation calculations are included in Attachment B.

VALET OPERATIONS ANALYSIS

The valet queuing operations analysis was performed based on the methodology outlined in ITE's *Transportation and Land Development*, 1988. The analysis was performed to determine if valet operations could accommodate vehicular queues without blocking travel lanes on Collins Avenue. Valet operations were analyzed for the number of valet attendants and required vehicle stacking for the redevelopment proposed traffic.

Proposed Valet Assumptions

The queuing analysis used the multiple-channel waiting line model with Poisson arrivals and exponential service times. The queuing analysis is based on the coefficient of utilization, ρ , which is the ratio of the average vehicle arrival rate over the average service rate multiplied by the number of channels.



Valet attendants will be stationed at the Collins Avenue porte-cochere and will walk/run to and from the proposed parking garage. Valet drop-off trip service time was calculated based on the time it would take a valet parking attendant to obtain and park a drop-off vehicle at the proposed parking garage. Valet pick-up trip service time was calculated based on the time it would take a valet parking attendant to bring a parked vehicle back to a patron at the valet stations for pick-up.

The calculated average service time for vehicles valeted from the porte-cochere on Collins Avenue is 4.5 minutes for valet drop-off and 4.4 minutes for valet pick-up. Detailed trip length calculations are included in Attachment C.

If the coefficient of utilization (average service rate/valet attendant service capacity) is greater than one (> 1), the calculation methodology does not yield a finite queue length. This result indicates overcapacity conditions for the valet area. The valet attendant service capacity is the number of total trips a valet attendant can make in a one-hour period multiplied by the number of valet attendants.

The analysis determined the required queue storage, M, which is exceeded P percent of the time. This analysis seeks to ensure that the queue length does not exceed the storage provided at a level of confidence of 99 percent (99%). Three (3) vehicle drop-off/pick-up spaces are provided based on the attached site plan for the porte-cochere valet drop-off/pick-up located along Collins Avenue.

Proposed Valet Analysis

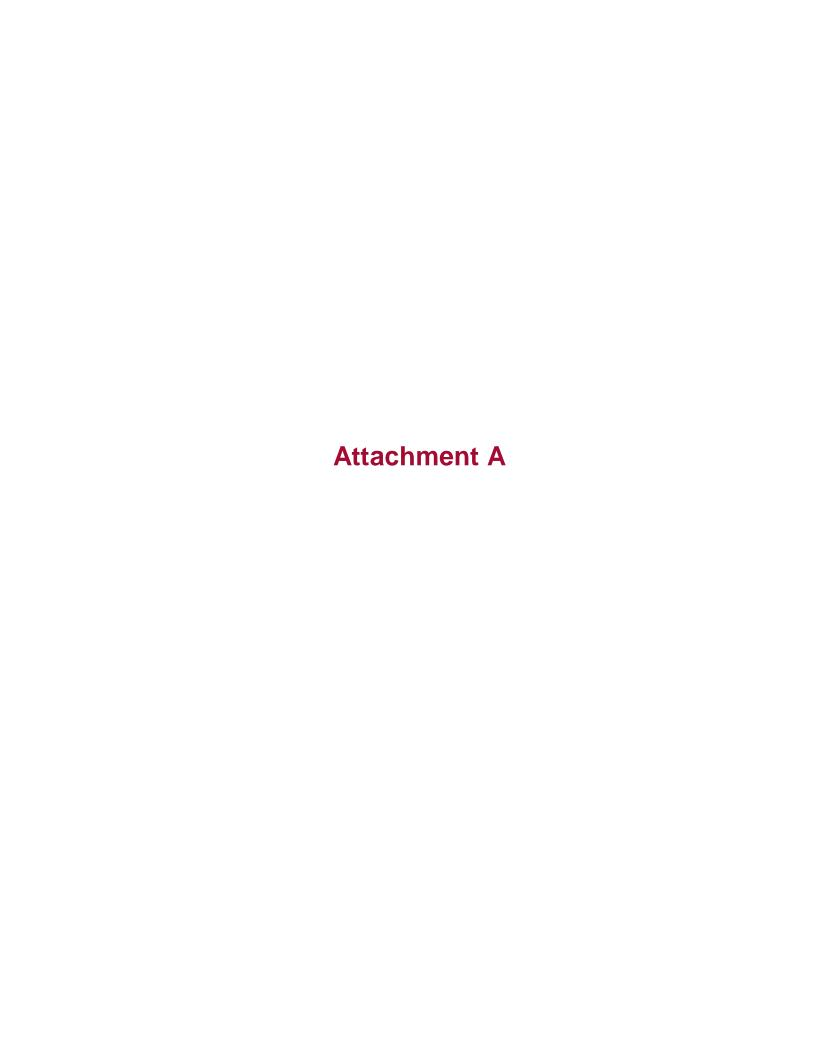
An iterative approach was used to determine the number of valet attendants required to accommodate the proposed redevelopment demand during the analysis hour and ensure that the 99th percentile valet queue does not extend beyond the designated valet service area. Detailed valet analysis worksheets are provided in Attachment D.

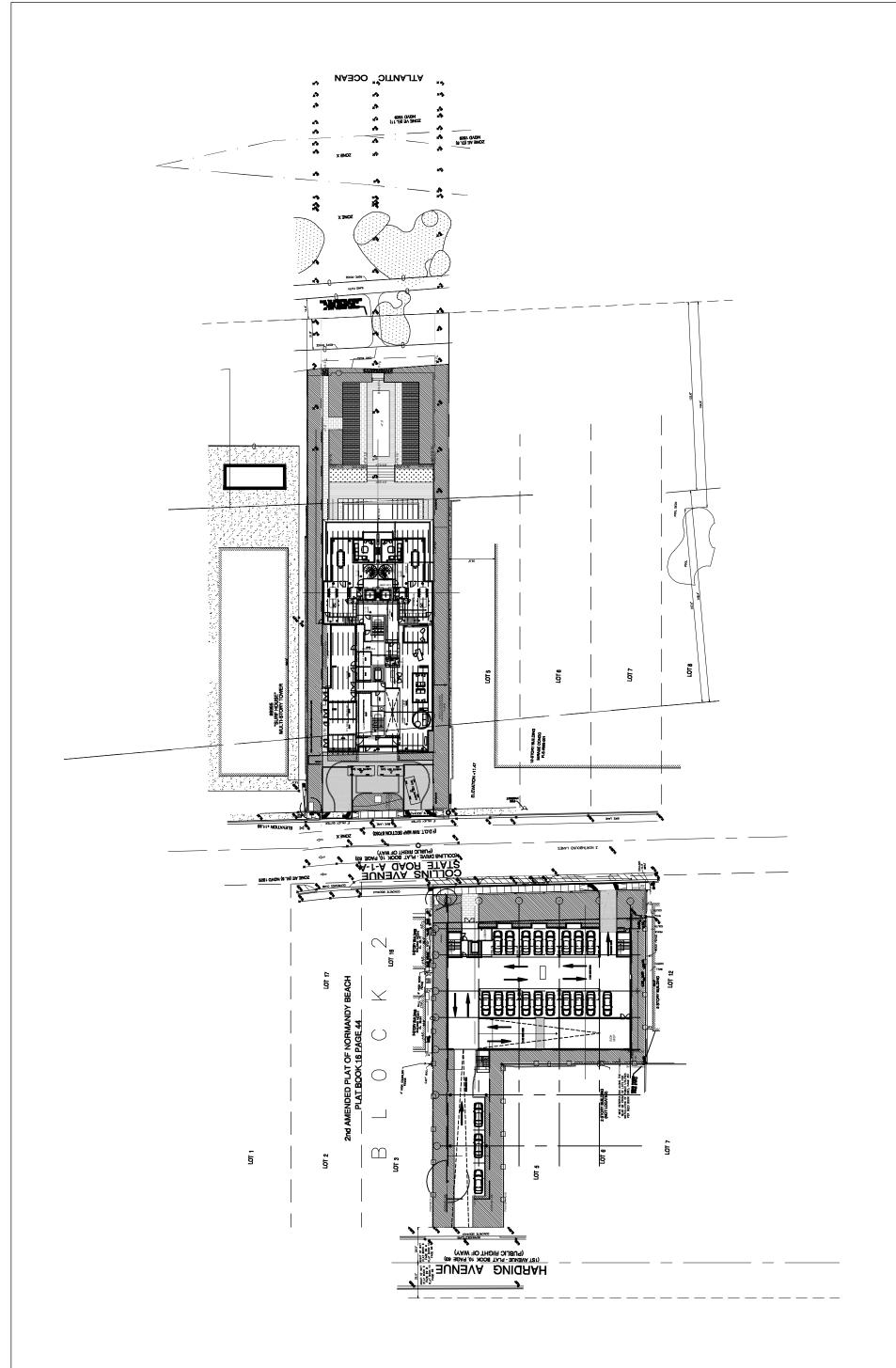
Results of the highest demand condition valet operations analysis demonstrate that two (2) valet attendants would be required so that the vehicle drop-off/pick-up storage would not be exceeded. Results of the typical demand conditions valet operations analysis demonstrate that one (1) valet attendant would be required so that the vehicle drop-off/pick-up storage would not be exceeded.

Proposed Valet Conclusion

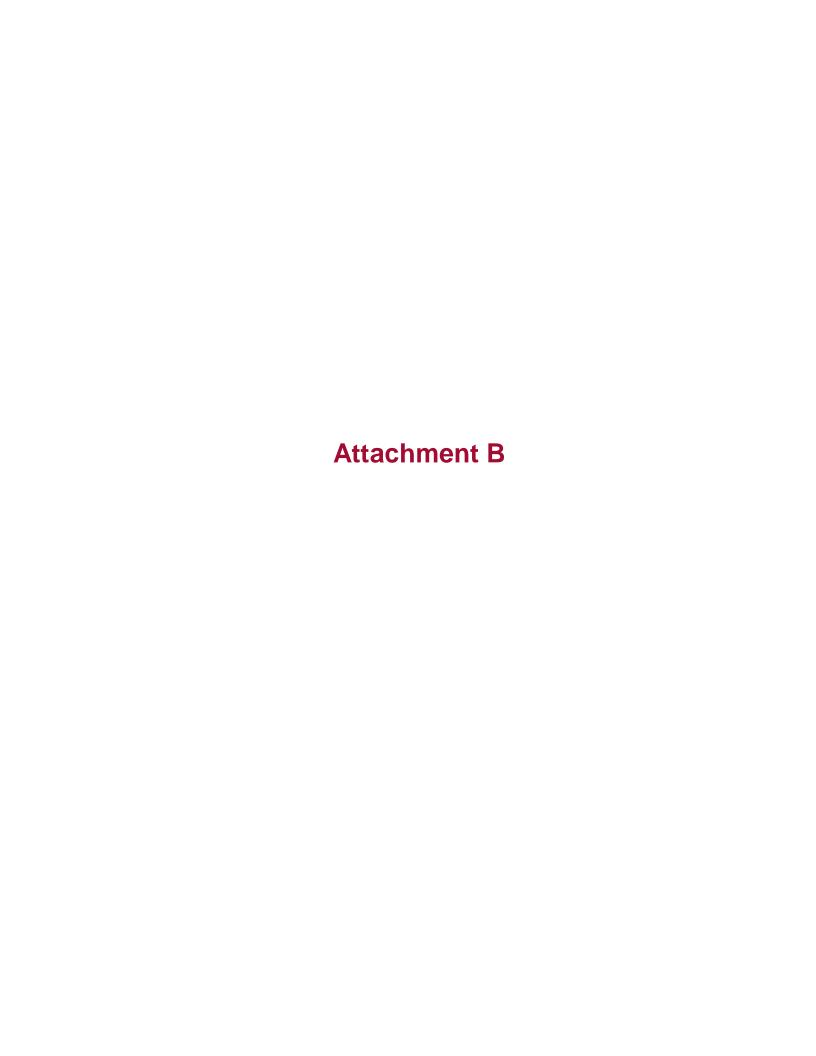
Based on the valet operations analysis performed, it was determined that the 99th percentile valet queues will not extend beyond the valet service area onto Collins Avenue. Based upon the conservative assumptions applied to the typical and highest traffic demand conditions, it was estimated that one (1) or two (2) valet attendants may be required during peak periods. It should be noted that projected vehicular volumes and estimated valet processing times were conservatively assumed in the analysis. If it is determined that valet processing times can be performed more efficiently and/or actual traffic volumes are lower than projected, a reduced number of valet attendants may be adequate to serve the site.

K:\FTL_TPTO\043792000- 8955 Collins Avenue\correspondence\valet\Valet Operations Analysis.docx









PROPOSED WEEKDAY AM PEAK HOUR TRIP GENERATION

			1	2	3	4	9	R	2 0	8 0	В	10	11	12	13	14	15		
ITE TRIP GENERATION CHARACTERISTICS		Land Use	Residential Condominium/Townhouse															ITE Land Use Code	230
NCHARA	TE	Edition	6																I
CTERIS.	1	Code	230															Rate	= (X)N]
S		Scale	16															Rate or Equation	LN(Y) = 0.8*LN(X)+0.26
	ΠE	Units	np															ion	0+0.26
DIRECTI	Per	드	17%																
DIRECTIONAL	Percent	Out	83%															Total:	
		드	7															7	
GROSS		Out	10															10	
S		Total	12															12	
INTE		Percent	%0:0															%0:0	
INTERNAL	೨	Trips	0															0	
EXT		'n	2															2	
EXTERNAL TRIPS		Out	10															10	
SIPS		Total	12															12	
PAS: CAPI		Percent	%0:0															%0:0	
PASS-BY CAPTURE	PB	Trips	0															0	
EX		п	2															2	
NET NEW EXTERNAL TRIPS		Ont	10															10	
RIPS	_	Total	12															12	

	Z	100	TOTAL	
PROPOSED TRIP GENERATION	2	10	12	
10.0% TAXI/SHARED-RIDE REDUCTION	0	1	1	
PROPOSED PERSONAL VEHICLE TRIPS	2	6	11	
10.0% SELF-PARK REDUCTION	0	1	1	
PROPOSED VALET TRIPS	2	8	10	

PROPOSED WEEKDAY PM PEAK HOUR TRIP GENERATION

				2		4	9	8	0	∞ ⊃	6 d	_	2 11	12	_	_	15		
ITE TRIP GENERATION CHARACTERISTICS		Land Use	Residential Condominium/Townhouse		3					8		10		5	13	14	2	ITE Land Use Code	230
N CHAR	IΤΕ	Edition	6																ı
ACTERIS	ITE	Code	230															Ra	- (X)N
STICS		Scale	16															Rate or Equation	1 N/V) - 0 82*! N/X)+0 32
	ΠE	Units	np															tion	X)+0 32
DIRECTI	Perc	ln	%29																
DIRECTIONAL DISTRIBUTION	Percent	Out	33%															Total:	-
		드	6															6	
GROSS		Out	4															4	
S		Total	13															13	
SAP CAP		Percent	%0'0															%0.0	
INTERNAL CAPTURE	ပ	Trips	0															0	
EXTE		드	6															6	
EXTERNAL TRIPS		Out	4															4	
RIPS		Total	13															13	
PAS CAP		Percent	%0.0															%0.0	
PASS-BY CAPTURE	PB	Trips	0															0	
E.		믹	6															6	
NET NEW EXTERNAL TRIPS		Out	4															4	
RIPS		Total	13															13	

	Z	OOL	TOTAL
PROPOSED TRIP GENERATION	6	4	13
10.0% TAXI/SHARED-RIDE REDUCTION	1	0	1
PROPOSED PERSONAL VEHICLE TRIPS	8	4	12
10.0% SELF-PARK REDUCTION	1	0	1
PROPOSED VALET TRIPS	7	4	11

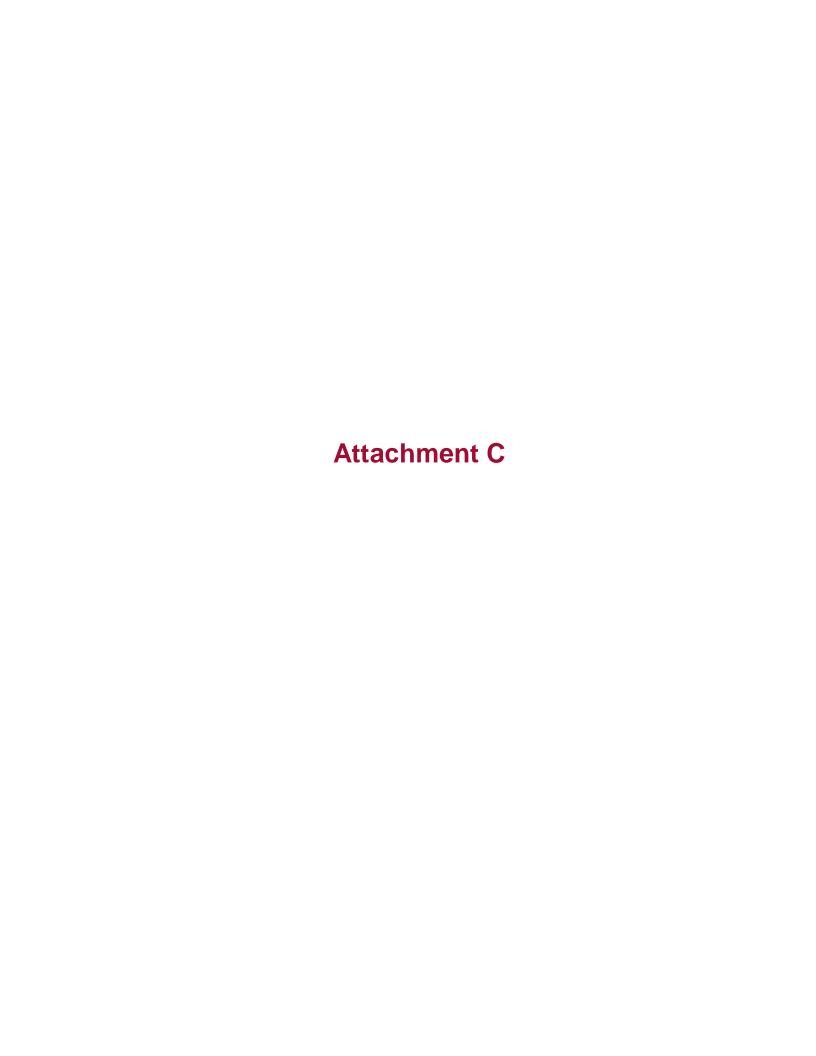
Hotel and Restaurant Valet Drop-off and Pick-up Traffic Data Summary Friday October 22, 2010

			Но	otel Valet Are	a Observatio	ns		
	Hotel Pick- up		Hotel Pick- Up Peak	Hotel Drop- off		Hotel Drop- Off Peak		Total Hotel
	Maximum	Hotel Pick-	Hour	Maximum	Hotel Drop-	Hour	Total Hotel	Peak Hour
Time	Queue	Up Volume	Volume	Queue	off Volume	Volume	Volume	Volume
18:00	0	0		3	18		18	
18:15	2	4		2	3		7	
18:30	2	6		3	7		13	
18:45	4	23	40	4	13	37	36	77
19:00	3	9		1	3		12	
19:15	2	6		2	7		13	
19:30	1	2		3	14		16	
19:45	0	0		2	4		4	
20:00	1	3		2	7		10	
20:15	1	3		1	2		5	
20:30	3	11		2	7		18	
20:45	3	13		2	6		19	

		Restauran	t Valet Area O	bservations		
	Restaurnt		Restaurant	Restaurant		Restaurant
	Pick-up	Restaurant	Pick-Up Peak	Drop-off	Restaurant	Drop-off
	Maximum	Pick-Up	Hour	Maximum	Drop-off	Peak Hour
Time	Queue	Volume	Volume	Queue	Volume	Volume
18:00	5	17		0	0	
18:15	4	13		2	7	8
18:30	3	9		0	0	
18:45	3	18		0	0	
19:00	4	15		1	1	
19:15	4	14		1	1	
19:30	5	18		1	1	
19:45	6	27		1	2	
20:00	5	18	81	1	1	
20:15	5	15		0	0	
20:30	5	15		0	1	
20:45	6	33		0	0	

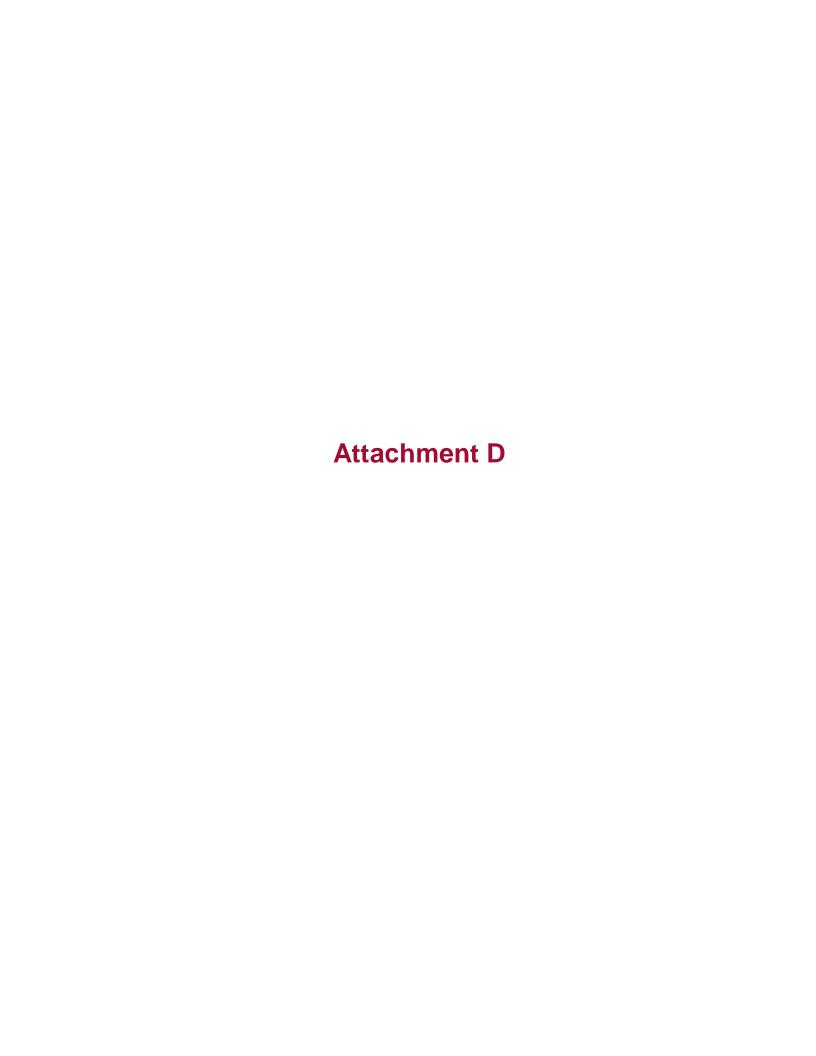
(
				Taxi vs Va	let Trips				
						Total Taxi	Total Site	Total Site	
	Valet Pick-	Valet Drop-	Total Valet	Taxi Pick-up	Taxi Drop-	Pick-up	Pick-up	Drop-off	Total Site
Time	up Trips	off Trips	Trips	Trips	off Trips	Trips	Trips	Trips	Trips
18:00	1	11	12	16	7	23	17	18	35
18:15	5	6	11	12	4	16	17	10	27
18:30	3	3	6	12	4	16	15	7	22
18:45	32	10	42	9	3	12	41	13	54
19:00	17	1	18	7	3	10	24	4	28
19:15	12	5	17	8	3	11	20	8	28
19:30	12	12	24	8	3	11	20	15	35
19:45	20	4	24	7	2	9	27	6	33
20:00	10	4	14	11	4	15	21	8	29
20:15	3	1	4	15	1	16	18	2	20
20:30	15	4	19	11	4	15	26	8	34
20:45	35	2	37	11	4	15	46	6	52

Taxi Trips Observed



	8955 Collins Avenue Parking Gara	age Calculated Average Travel Time	
	VALET [DROP-OFF	
VEHICL	E TRAVEL TIME	VALET ATTENDANT	TRAVEL TIME
Travel Times (Assume	15 mph speed)	Travel Times (Assume	5 ft/s speed)
To Valet G	arage (In vehicle)	Return from Valet Garage (W	alk/Run) to Valet Area
To Valet G Distance	iarage (In vehicle) Travel Time	Return from Valet Garage (W. Distance	alk/Run) to Valet Area Travel Time
	,	9 ,	•
Distance 0.4564 miles	Travel Time	Distance	Travel Time

	8955 Col	lins Avenue Parking Ga	arage C	alculated Average Travel Time	
		VALE	ET PICK	-UP	
VALET A	ATTENDANT TRAV	EL TIME		VALET ATTENI	DANT TRAVEL TIME
Travel Times (Assum	ne 5 ft/	's speed)		Travel Times (Assume	15 mph speed)
To Valet G Distance 0.0966 mi Controlled Delay Total Time		avel Time 1.7 minutes	\rightarrow	Return from Valet Garage (In Distance 0.4367 miles	Vehicle) to Valet Area Travel Time 1.7 minutes



Proposed Weekend (Highest Demand Condition) Peak Hour of Generator

Porte-Cochere: 8955 Collins Avenue to Parking Garage

(+())	:	!)			
Arrival Kate	<u>Z</u>	OUT						
	7	4	veh/hr	Number	Number of Valet Attendants (N) =	ndants (N) =	7	
ı			ſ		Level of C	Level of Confidence =	0.99	
1			ĺ	Sto	Storage Provided On-Site =	ed On-Site =	က	vehicles
Service Rate	Z	DUT		Total Entering and Exiting Vehicles(q) =	and Exiting √	/ehicles(q) =	7	veh/hr
	4.50	4.40	mins/veh	Service Capacity per N (60 mins/Service Rate) (Q) =	mins/Service	: Rate) (Q) =		13.44 veh/hr/pos
			1	Ä	verage Servio	Average Service Rate (t) =	4.46	4.46 mins/veh
Control	Control Delay =		min			rho (t/Q) =	0.409	
			z	N-7	_			
			_		0	P(n=0)=	1.000	
			7		_	P(n=1)=	0.818	
			က		7	P(n=2)=	0.000	
		Expected	(avg.) numb	Expected (avg.) number of vehicles in the system	E(m)=	0.16		
	Ш	xpected (av	vg.) number o	Expected (avg.) number of vehicles waiting in queue	E(n)=	0.98		
				Mean time in the queue	E(w)=	06.0	mins	
				Mean time in system	E(t)=	5.36	mins	

vehicles

0.1

1.00% of the times is equal to

Queue length which is exceeded

23.76% 1.00%

Proportion of customers who wait (P) (E(w) > 0)=

Probability of a queue exceeding a length (M) P(x > M)=

Proposed Weekend (Typical Demand Condition) Peak Hour of Generator

Dorta-Cochara: 8055 Collins Avanua to Parking Garage

		_	Porte-Cocher	Porte-Cochere: 8955 Collins Avenue to Parking Garage	rking Garage			
Arrival Rate	Z	OUT						
	2	1	veh/hr	Numbe	r of Valet Atte	Number of Valet Attendants (N) =	_	
			l		Level of (Level of Confidence =	0.99	
			[S	torage Provid	Storage Provided On-Site =	2	vehicles
Service Rate	Z	OUT		Total Entering and Exiting Vehicles(q) =	and Exiting	Vehicles(q) =	က	veh/hr
	4.50	4.40	mins/veh	Service Capacity per N (60 mins/Service Rate) (Q) = 13.43 veh/hr/pos	mins/Service	e Rate) (Q) =	13.43	veh/hr/pos
					Average Serv	Average Service Rate (t) =		4.47 mins/veh
Contr	Control Delay =		min			rho (t/Q) = 0.223	0.223	
			z	2	N-1			
			~		0	P(n=0)=	1.000	
			5		_	P(n=1)=	0.000	
		Expected	d (avg.) numb	Expected (avg.) number of vehicles in the system	E(m)=	90.0		
	_	Expected (a	vg.) number o	Expected (avg.) number of vehicles waiting in queue	E(n)=	0.29		
				Mean time in the queue	E(w)=	1.28	mins	
				Mean time in system	E(t)=	5.75	mins	

	vehicles
22.33% 1.00%	0.1
Proportion of customers who wait (P) $(E(w) > 0) = Probability of a queue exceeding a length (M) P(x > M) = P(x > M)$	1.00% of the times is equal to
Proportion of cust Probability of a queue ex	Queue length which is exceeded

VOLUNTARY PROFFER



Carter N. McDowell
Tel 305-350-2355
Fax 305-351-2239
cmcdowell@bilzin.com

October 7, 2016

Guillermo Olmedillo Town Manager Town of Surfside 9293 Harding Avenue Surfside, FL 33154

Re: Voluntary Proffer for ASRR Suzer Project at 8955 Collins Avenue

Project No.: 08-1763.26

Dear Mr. Olmedillo:

This firm represents ASRR Suzer 8955 LLC, the applicant ("Applicant') and owner of the property located at 8955 and 8926 Collins Ave and 8943 Harding Avenue in the Town Surfside (the "Property"). As you are aware the Applicant has applied for site plan approval for the development of a residential condominium on the Property (the "Project").

The Project consists of two structures to the east and west of Collins Avenue. The primary 12-story condominium structure located on the eastern lots will contain 16 residential units and associated amenities. This structure will replace the former Winter Garden condominium, which contained approximately 44 residential units. The secondary three-story structure, located on the western lots, will provide the Project's 49 parking spaces along with recreational uses and related facilities.

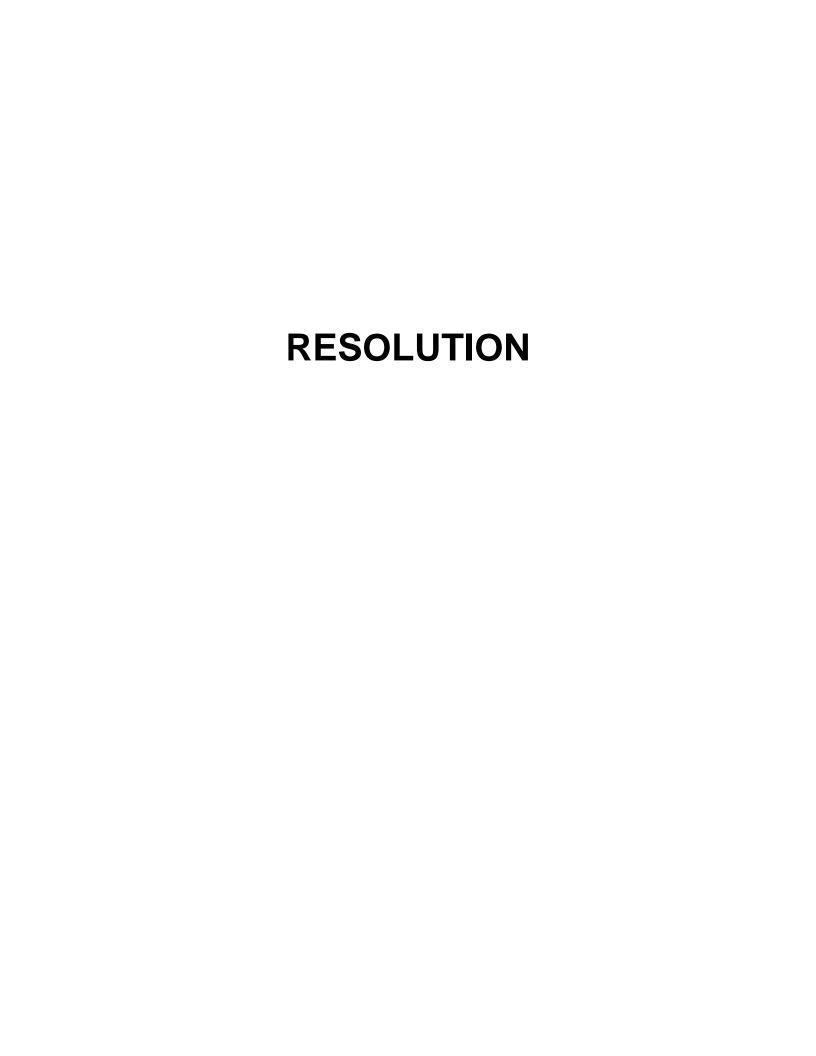
As the Town has not adopted its own impact fees, in lieu of those impact fees for the Project, as part of its application for Site plan approval the Applicant hereby proffers to make a voluntary contribution of \$10,000 per condominium unit, totaling \$160,000, to the Town of Surfside prior to the issuance of the main building permit for the construction of the Project. The Applicant suggests that these funds be used for recreational improvements to the beach and along the shoreline or pedestrian improvements along the southern portion of Collins Avenue, but leaves the final determination as to the use of these funds for capital improvements to the discretion of the Town Commission. Please do not hesitate to contact me should you have any questions or need additional information.

Carter N. McDowell

CNM

cc: Sarah Sinatra Gould Linda Miller, Esq

MIAMI 5174335.2 82110/47752



RESOLUTION NO. 16-Z-0

A RESOLUTION OF THE TOWN COMMISSION OF THE TOWN SURFSIDE, FLORIDA, APPROVING A SITE PLAN APPLICATION, PURSUANT TO SECTION 90-41 ET SEO. OF THE ZONING CODE TO PERMIT THE DEVELOPMENT OF PROPERTY LOCATED ON THE EAST AND WEST SIDES OF COLLINS AVENUE WITH THE ADDRESSES OF 8955 COLLINS AVENUE AND 8926 COLLINS AVENUE AND 8943 HARDING AVENUE FOR 16 CONDOMINIUM UNITS AND A PARKING STRUCTURE AND RECREATIONAL AMENITIES **CONDITIONS** APPROVAL: **OF PROVIDING** FOR **SEVERABILITY CLAUSE** AND **PROVIDING FOR** AN EFFECTIVE DATE.

I. RECITALS.

WHEREAS, ASRR SUZER 8955, LLC ("Applicant"), Owners of the properties located at 8955 Collins Avenue and 8926 Collins Avenue and 8943 Harding Avenue, Surfside, FL 33154, with a general location of the east and west sides of Collins Avenue south of 90th Street, Surfside, FL, (the "Property") submitted an application to the Town of Surfside, Florida (the "Application") on May 4, 2016, requesting site plan approval for a development of a 12 story tower housing 16 condominiums and associated amenities, and a 3 story parking structure with recreational uses and related facilities; and

WHEREAS, the project proposes to demolish approximately 58 existing dwelling units of an existing condominium known as Winter Gardens; and

WHEREAS, the project proposes to reduce the total number of existing dwelling units (58) by a net of 42 units for a total of 16 dwelling units, and slightly fewer total bedrooms; and

Plans are on file and may be examined in the Building Department entitled "8955 Collins," which plans may be modified at public hearing (hereinafter referred to as the "Plans") prepared by Kobi Karp Architecture and Interior Design and consisting of 94 Plan sheets.

Legal Description: See attached Attachment "A" "Legal Description"

ADDRESS: 8955 Collins Avenue and 8926 Collins Avenue and

8943 Harding Avenue, Surfside, FL 33154

WHEREAS, on September 1, 2016, the Town's Development Impact Committee, after notice posted on the Town's website, met in a televised meeting, reviewed the

Application and made discussed the application and provided guidance to the Applicant regarding the criteria set forth in the Town's Zoning Code; and

WHEREAS, on October 27, 2016, the Planning & Zoning Board, at a duly noticed and televised quasi-judicial public hearing, after reviewing the Application and hearing from its professional staff, the Applicant, and members of the public, considered the requirements of the Town Zoning Code and the Application's consistency with the Town of Surfside's Comprehensive Plan and recommended the Application for approval with conditions by the Town Commission; and

WHEREAS, on November 10, 2016, the Town Commission, at a duly noticed and televised quasi-judicial public hearing, reviewed the Application and hearing from its professional staff, the Applicant, and members of the public, and considering the recommendation of the Planning & Zoning Board, the requirements of the Town Zoning Code, the Application's consistency with the Town of Surfside's Comprehensive Plan, and the substantial competent evidence presented at the hearing.

NOW THEREFORE, BE IT RESOLVED BY THE TOWN COMMISSION OF THE TOWN OF SURFSIDE, FLORIDA, APPLICABLE TO APPLICANT, ITS SUCCESSORS AND/OR ASSIGNS, AS FOLLOWS:

II. INCORPORATION OF RECITALS AND FINDINGS OF FACT.

- A. All recitals set forth above are incorporated into the body of this Resolution as if same were fully set forth herein.
- B. The Town Commission finds that the proposed Site Plan is in compliance with the requirements and criteria set forth in the applicable Town Code and the Comprehensive Plan, as approved with conditions as stated below.

II. APPROVAL AND CONDITIONS OF APPROVAL.

- A. The Applicant's request for approval of the site plan, consisting of 16 condominium units with a 105,277 square foot residential building on the east lot and a 45,535 square foot parking structure with a tennis court on the west lot is approved with conditions.
- B. The following are conditions of approval:
 - 1. The underground utilities on the approved site plan shall be installed without alternatives. The Applicant shall demonstrate that the underground utilities will be accommodated in the configuration proposed prior to a foundation permit.
 - 2. The Applicant voluntarily proffers \$160,000 to the Town, to be payable prior to the issuance of the main building permit for the construction of the Project.

- 3. All voluntary proffers and commitments made to the Town of Surfside pursuant to the Resolution, including but not limited to those described in these Conditions, shall be binding upon Applicant, its heirs, successors and assigns, and, as to payments, shall be due and payable, or in the event of an action, shall be performed, in strict compliance with the manner and within the time frames set forth in these Conditions and any change in ownership, or modification of the site plan or design, whether substantial or minor in nature, shall not excuse the performance or the payments, all of which are part of the Conditions subject to which the Applicant's request for site plan approval were granted.
- 4. Sand excavated seaward of the Coastal Construction Control Line shall be subject the ""Beach Sand Quality" regulations pursuant to Chapter 34, Division 2 of the Town's Code of Ordinances.
- 5. The Applicant, its successors and assigns shall comply with all Town laws, ordinances, and resolution at the time of approval of the site plan. In the event the Applicant obtains a building permit and the permit expires, it shall be required to comply with Section 14.55 entitled "Vacant lots or buildings" of the Town of Surfside Code, including but not limited to the posting of a bond to defray the cost the Town may incur if required to secure and maintain the site, if necessary, and as may be required by the Building Official.
- 6. The Applicant for this purpose shall provide a bond not to exceed five percent of the construction cost, as required by the Building Official. These funds shall be used to secure property and the construction site in the event construction is abandoned, or ceases prior to completion, or to repair public infrastructure damaged by construction and to maintain the site during abandonment.
- 7. A bond or equivalent amount of cash, in an amount not to exceed five percent of the construction cost, shall be posted to replace public property damaged during the construction of the project, pursuant to the terms of Section 14.30 of the Town Code. The final determination regarding what property shall be replaced will be in the reasonable determination of the Director of Public Works. The Director of Public Works and the Building Official shall determine the amount jointly. The bond or cash equivalent shall be posted prior to the issuance of any building permit. The bonding requirements of this condition and the immediately preceding condition may be satisfied by posting one bond that covers both conditions.
- 8. The Applicant shall maintain an interactive website during construction and provide for a maximum of 24 hour response complaint/response mechanism for

- nearby property owners. The website URL will be advertised by the Applicant to Town residents.
- 9. The Applicant shall conduct an audit of the construction costs at the conclusion of the construction and shall pay the difference in the building permit fee, if any, prior to Certificate of Occupancy.
- 10. The Applicant shall maintain all landscaping materials on site in good condition, replacing diseased, dying or dead plant material as necessary so as to present a healthy and orderly appearance at all times.
- 11. The Applicant agrees to design the project to be LEED silver certifiable.
- 12. The Applicant shall submit plans for the construction of an appropriate barrier between the construction site and adjoining properties in order to minimize blowing of sand and dust and construction debris. The Applicant shall comply with the regulations of the Code of the Town of Surfside relating to construction site operations including construction hours and fencing. The Applicant will use its good faith efforts to minimize vibration and noise during construction of the project. Applicant and/or its contractors will assign personnel during construction to minimize sand, dust and debris from vehicles entering Collins Avenue from the construction site.
- 13. Sixty days prior to submittal of its request for a demolition permit, Applicant shall submit a demolition plan to Town Manager and Town Building Official that meets all Federal, State, and local requirements and that recycles a minimum of eighty percent (80%) of the demolition material.
- 14. The Applicant shall provide a chain link construction fence with a windscreen, as required by the Town Code. The windscreen shall display a rendering of the project and be maintained in good condition throughout the construction process.
- 15. The Applicant shall meet all requirements of the Department of Public Works for the location and design of trash containers prior to the issuance of a building permit. All service roll gates shall be at least 15 feet high and shall be of a decorative design to enhance the aesthetics of the building.
- 16. The Applicant shall meet all requirements of the Department of Public Works and Miami-Dade County for storm drainage services.

- 17. The Applicant shall present evidence of a Construction Parking Plan for the provision of off-street parking outside of Town limits or on Applicant's property within the Town, for construction workers during the period of construction of the approved project prior to the issuance of a building permit. The Applicant and the Applicant's general contractor shall direct all workers not to park their vehicles in residential neighborhoods or lease parking spaces from Town residents or park in Town parking lots and Town parking metered spaces. The Construction Parking Plan shall be reviewed and if found satisfactory and approved by the Town Manager prior to the issuance of a building permit.
 - 18. The Applicant and the Applicant's contractors are responsible to enforce the Construction Parking Plan with all employees, contractors and subcontractors. The Applicant shall be fined five hundred dollars (\$500) for each parking ticket issued to construction workers for parking in residential neighborhoods or Town public parking while working on the construction site (limit of one fine per vehicle per day). The construction parking plan shall provide the following:
 - (a) The Applicant agrees that all contractor and subcontractor agreements applicable to this development shall include a separate clause prohibiting construction workers from parking on residential streets or public parking lots and that Applicant shall submit the proposed clause for the approval of the Town Manager or Town Manager Designee within 45 days of the effective date of this Resolution.
 - (b) Applicant shall provide monthly reports to the Town Manager of any problems or complaints with regard to workers parking their vehicles in residential neighborhoods; and
 - (c) If the Town Manager deems necessary, the Applicant shall provide more frequent reports and develop additional preventive measures to protect the residential neighborhoods.
 - 19. Any change in ownership of the current property owner, up to and including the turnover of ownership to the condominium association, greater than twenty percent (20%) shall be fully disclosed in writing to the Town Manager and Town Attorney immediately upon said change occurring. Any change of ownership of the project shall not extend or modify any of the dates for payment or performance included in this Resolution or in any related agreements referenced in this Resolution nor shall any change of ownership modify or excuse or extend any of the payment obligations contained in this Resolution or in any related agreements referenced in this Resolution. All

- payment obligations and performance obligations of any kind set forth in this Resolution and in these Conditions are binding on the Applicant, its heirs, successors and assigns.
- 20. The Applicant shall obtain a certificate of occupancy and certificate of use from the Town once compliance with all terms and conditions of this Development Order is met. The certificate of occupancy and certificate of use shall be subject to cancellation upon violation of any of the Conditions, in accordance with the law.
- 21. The Applicant will provide a perpetual, irrevocable easement in favor of the public encumbering the eastern area of the Property, including the area commonly referred to as the "hardpack" with public access up to the Erosion Control Line which includes the beach walking path and the dune ("the "Easement"). The Easement shall be executed by the Applicant prior to the Town Commission approval of the Application and held in escrow by Bilzen Sumberg Baena Price & Axelrod, LLP. Upon the Applicant's election to proceed under the approval of the Application, the Easement shall be released from escrow and recorded by the Applicant in the Public Records of Miami-Dade County. (Attachment "B")
- 22. The applicant shall provide a Unity of Title in a form acceptable to the Town Attorney for all parcels included in the site plan to the Town prior to the issuance of the first building permit.
- 23. The Applicant shall provide water/sewer fees to the Town of Surfside in the amount prescribed in Town Code Section 78-83 and calculated using all fixtures in the buildings. Said fee shall be paid at the issuance of a Building Permit and there shall be no offset for existing fixtures if such offset is prohibited by law. The Applicant shall ensure the Town's water/sewer infrastructure is ready to receive the approved utility connections referenced in Condition 1 above. At the option of the Town, the Town may allow the Applicant to construct improvements to the Town water/sewer infrastructure and provide a partial credit to the Applicant on the basis of one-half the reasonable cost of improvements.
- 24. The Applicant shall provide the Town with a detailed schedule for the construction of the project (the "Construction Schedule") within sixty (60) days of approval of the Application by the Town Commission. Any modification shall be submitted in the same manner.
- 25. The operation of the tennis courts will be limited to hours no later than 9 p.m. daily.

IV	Resolution is determined to be invalid, illegal or unconstitutional by a court or agency of competent jurisdiction, such decision shall in no way affect the remaining portions of this Resolution, which shall remain full force and effect.
V.	EFFECTIVE DATE. This Resolution shall become effective upon adoption.
	PASSED AND ADOPTED this day of, 2016.
	Motion by, Second by,
	FINAL VOTE ON ADOPTION Commissioner Daniel Gielchinsky Commissioner Michael Karukin Commissioner Tina Paul Vice Mayor Barry Cohen Mayor Daniel Dietch
	Daniel Dietch, Mayor ATTEST:
	Sandra Novoa, MMC Town Clerk
	APPROVED AS TO FORM AND LEGAL SUFFICICENCY FOR THE TOWN OF SURFSIDE ONLY:
~	Linda Miller, Town Attorney
	STATE OF FLORIDA) COUNTY OF MIAMI-DADE)
	I, Sandra Novoa, MMC, Town Clerk of the Town of Surfside, Florida, do hereby certify that the above and foregoing is a true and correct copy of Resolution No.16-Zadopted by the Town Commission at its meeting held on the 10th day of November, 2016. Issued:
	Sandra Novoa, MMC Town Clerk

ATTACHMENT "A"

Legal Description of Property

Lots 3 and 4 in Block 1A of "2nd Amended Plat of Normandy Beach" according to the Plat thereof as recorded in Plat Book 16 at Page 44 of the Public Records of Miami-Dade County, Florida.

AND

A parcel of land lying East of Block 1-A, "2nd Amended Plat of Normandy Beach" according to the Plat thereof as recorded in Plat Book 16 at Page 44 of the Public Records of Miami-Dade County, Florida; and lying West of the Erosion Control Line as shown on establishment of EROSION CONTROL LINE, according to the Plat thereof, as recorded in Plat Book 105, Page 62, of said Public Records, and Lying South of the Easterly extension of the North line of Lot 3 of said Block 1-A; and lying Northerly of the Easterly extension of the South line of Lot 4 of said Block 1-A.

AND

Lots 13, 14, and 15, LESS the East 10 feet thereof, Block 2, SECOND AMENDED PLAT OF NORMANDY BEACH, according to the Plat thereof, recorded in Plat Book 16, Page 44, of the Public Records of Miami-Dade County, Florida.

AND

Lot 4, Block 2, SECOND AMENDED PLAT OF NORMANDY BEACH, according to the Plat thereof, recorded in Plat Book 16, Page 44, of the Public Records of Miami-Dade County, Florida.

Prepared by and Return To: Carter N. McDowell, Esq. Bilzin Sumberg Baena Price & Axelrod, LLP 1450 Brickell Avenue, Suite 2300 Miami, FL 33131

GRANT OF PERPETUAL BEACH ACCESS EASEMENT AGREEMENT

THE GRANT OF PERPETUAL BEACH ACCESS EASEMENT AGREEMENT (the "Agreement") is made as of November 10, 2016 by ASRR SUZER 8955 LLC, a Delaware limited liability company ("Grantor") and the TOWN OF SURFSIDE, FLORIDA, a municipal corporation under the laws of the State of Florida ("Grantee").

RECITALS

WHEREAS, Grantor is the owner of that certain real property situated, lying and being in the Town of Surfside, Miami-Dade County, Florida more particularly described in Exhibit "A" attached hereto and made apart hereof (the "Property"); and

WHEREAS, the Grantor intends to develop a condominium and related improvement	ents
on the Property (the "Project") in accordance with the site plan prepared by Kobi K	Carp
Architecture and Interior Design, Citterio-Viel & Partners, and Enea Garden Design, da	ated
October 11, 2016, which was approved by the Town pursuant to Resolution	on
November, 2016 (the "Site Plan"); and	_

WHEREAS, Grantee is a municipal corporation authorized under its charter to provide for the general welfare of the people of the Town of Surfside, Florida and in order to provide for the general welfare it deems it necessary to obtain a non-exclusive perpetual easement over and across and the non-exclusive right to utilize that portion of the Property described in Exhibit "B" attached hereto and made a part hereof (the "Easement Parcel") for public recreational uses, as hereinafter provided.

NOW THEREFORE, in consideration of ten dollars (\$10.00) and other good and valuable consideration, the receipt and sufficiency of which is hereby acknowledged, Grantor and Grantee agree as follows:

- 1. <u>Recitals</u>. The Recitals to this Agreement are true and correct and hereby incorporated by reference and made a part hereof.
- 2. <u>Grant of Easement</u>. Grantor hereby grants and conveys to Grantee a non-exclusive easement over and across and the non-exclusive right to utilize for public beach and recreation uses the Easement Parcel.

- 3. <u>Improvements by Grantor and Grantee</u>. Grantor and Grantee shall not construct any improvements within the Easement Parcel, other than the sand roadway within the Hard Pack Area, as hereinafter defined.
- 4. <u>Maintenance of Easement Parcel</u>. Grantee, at its sole cost and expense, shall maintain the Easement Parcel in good condition and repair, as currently maintained by Grantee.
- 5. <u>Hard Pack Parcel</u>. That portion of the Easement Parcel more particularly described in Exhibit "C" attached hereto and made a part hereof (the "Hard Pack Parcel") is currently improved with a hard pack sand roadway running north and south (the "Hard Pack Area"). Grantor and Grantee agree not to obstruct the Hard Pack Area except as permitted pursuant to Section 7 below.
- 6. <u>Restrictions</u>. The Easement Parcel shall be used by Grantee and Grantor only for lawful purposes in conformance with all applicable laws and no use or operation shall be made, conducted or permitted which is in violation of any applicable law.
- 7. Temporary Construction. Grantor reserves the right to utilize the Easement Parcel as reasonably necessary in connection with the construction and maintenance of the Project provided such construction activities shall not unreasonably interfere with the use of the Easement Parcel. Prior to undertaking any construction that utilizes the Easement Parcel, Grantor shall obtain all permits and approvals required by all applicable governmental agencies, including the Town of Surfside, Florida, Miami-Dade County, Florida and the State of Florida.
- 8. Representation of Grantor. Grantor represents and warrants to Grantee that:
 - A. Grantor owns fee simple title to the Easement Parcel free and clear of all liens and encumbrances other than taxes and assessments which are not now due and payable.
 - B. Grantor is a duly formed company in good standing in the State of Florida.
 - C. Grantor is duly authorized to execute and deliver this Agreement and all company action required to authorize the execution of this Agreement by Rotem Rosen and Danny Avidan as authorized signatories on behalf of Grantor has been taken.
 - D. This Agreement is the valid and binding obligation of Grantor enforceable in accordance with its terms.
- 9. <u>Condominium Association</u>. Grantor covenants and agrees that this Agreement shall be binding upon the condominium association and the condominium association shall become the successor Grantor.
- 10. <u>Covenant Running with Land</u>. All covenants, conditions, restrictions, reservations and other provisions contained in this Agreement shall constitute covenants

- running with the land and shall be binding on the parties hereto and their successors or assigns.
- 11. <u>Public Access</u>. The Easement Parcel shall be used in perpetuity for the uses herein authorized; provided, however, that Grantee may determine by resolution of the Town of Surfside, Florida after a duly advertised public hearing that it is in the best interest of the health, safety and welfare of the public to discontinue such use, in whole or part, in which case the Grantee shall execute an amendment or termination of this Agreement, as appropriate. This Agreement may not be terminated, modified or amended except by an instrument in writing signed by the parties.
- 12. <u>Limitation of Liability</u>. To the extent applicable, the easement granted by Grantor pursuant to this Agreement is for outdoor recreational purposes in accordance with Section 375.251, Florida Statutes and Grantor's liability shall be limited in accordance with the provisions of that statute, to the extent applicable.
- 13. <u>No Joint Venture</u>. Nothing in this Agreement shall be deemed or construed by either party or by any third person to create the relationship of principal and agent or of limited or general partners or of joint ventures or of any other association or agency relationship between the parties.
- 14. <u>Entire Agreement</u>. This Agreement contains the complete understanding and agreement of the parties hereto with respect to the easements granted herein, and all prior representations, negotiations, and understandings are superseded hereby.
- 15. Headings. The section headings are for convenience only and do not define, modify or limit any of the terms and provisions hereof. The parties hereto acknowledge that the terms and provisions of this Agreement have been fully negotiated between the parties and that each party has been afforded the opportunity to engage, if such party desires, legal counsel to assist in the preparation, negotiation, and drafting of this Agreement. Accordingly, the terms and provisions of this Agreement shall not be interpreted for or against either party as the drafting party. The terms "herein", "hereby", "hereof, "hereto", "hereunder" and any similar terms refer to this Agreement in its entirety and not solely to the particular section or paragraph in which the term is used.

[Signatures appear on following pages]

	2016
Signed, witnessed, executed and acknowled	ged this $\frac{3}{2016}$ day of $\frac{2016}{2016}$, 2016.
WITNESSES:	GRANTOR:
Signature Allison Davis Print Name Signature	ASRR SUZER 8955 LLC, a Delaware limited liability company By: Name: Roter Roser Title: Authorized Signatory
Isabelle Bassalian Print Name	
STATE OF NEW YORK)) SS COUNTY OF NEW YORK)	
The foregoing instrument was acknowledged	owledged before me this 2 day of October, 2016, s an Authorized Signatory of ASRR Suzer 8955 LLC,
a Delaware limited liability company. Per	rsonally Known or Produced Identification
Type of Identification Produced: _	
Patricia M. Lemanski NOTARY PUBLIC, STATE OF NEW YORK Registration, OilLefall3145 Qualified in New York County Commission Expires July 19, 20	Print or Stamp Name: Notary Public, State of Commission No.: N/A My Commission Expires:

Signed, witnessed, executed and acknowledged	this 31 day of 00 to be , 2016.
WITNESSES:	GRANTOR:
Signature Allison Davis Print Name Signature Tsabelle Bassalian Print Name	ASRR SUZER 8955 LLC, a Delaware limited liability company By: Name: Danny Avidan Title: Authorized Signatory
STATE OF NEW YORK)) SS COUNTY OF NEW YORK)	
by Danny Avidan as an	edged before me this 2 day of October, 2016, Authorized Signatory of ASRR Suzer 8955 LLC, hally Known or Produced Identification
. Type of Identification Produced: Patricia M. Lemanski NOTARY PUBLIC. STATE OF NEW YORK Registration No. 011E6113145	Print or Stamp Name: Notary Public, State of Commission No.: N/A
Qualified in New York County Commission Expires July 19, 20	My Commission Expires:

JOINDER BY LENDER

BANK LEUMI USA, New York banking corporation, and beneficiary under that certain Negative Pledge from ASRR SUZER 8955 LLC, a Delaware limited liability company, recorded at the Office of the County Clerk of Miami-Dade County as CFN 20160284046 Book 30075 Pages 4135-4141 and covering all/or a portion of the property described in the foregoing Beach Access Easement Agreement, does hereby acknowledge that the terms of this Beach Access Easement Agreement are and shall be binding upon the undersigned and its successors and assigns.

Witnesses:	BANK LEUMI USA, New york corporation
Print name: Chaistomer Gress Print name: Chalon Polito	By: Roland M. Caldyn Print Name: Roland M. Cablayan Print Title: Vice President Date: 16/31/2016
STATE OF New York	
	ledged before me on <u>(toxy 31</u> , 2016, by EUMI USA, a New York corporation, on behalf
of the bank. He/she is personally known to me identification.	
SEAdiana DeCastro Notary Public, State of New York No. 01DE6334862 Qualified in New York County Commission Expires Dec. 21, 2019	Notary Public, State of New York Print Name: Diana De Castro Commission Expires: 12/21/19

ATTEST:	GRANTEE:		
Sandra Novoa, CMC Town Clerk	TOWN OF SURFSIDE, a Florida municipal corporation		
APPROVED AS TO FORM LEGALITY FOR USE AND RELIANCE OF THE TOWN OF SURFSIDE, FLORIDA	Guillermo Olmedillo Town Manager		
Town Attorney	Date		
STATE OF FLORIDA)) SS COUNTY OF MIAMI-DADE)			
· -	acknowledged before me this day of no Olmedillo as Town Manager of the Town of		
Surfside, a Florida municipal corporation identification Type of identification	. He is personally known or produced produced:		
	Print or Stamp Name: Notary Public, State of Commission No.: N/A My Commission Expires:		

EXHIBIT "A"

Legal Description of Property

Lots 3 and 4 in Block 1A of "2nd Amended Plat of Normandy Beach" according to the Plat thereof as recorded in Plat Book 16 at Page 44 of the Public Records of Miami-Dade County, Florida.

AND

A parcel of land lying East of Block 1-A, "2nd Amended Plat of Normandy Beach" according to the Plat thereof as recorded in Plat Book 16 at Page 44 of the Public Records of Miami-Dade County, Florida; and lying West of the Erosion Control Line as shown on establishment of EROSION CONTROL LINE, according to the Plat thereof, as recorded in Plat Book 105, Page 62, of said Public Records, and Lying South of the Easterly extension of the North line of Lot 3 of said Block 1-A; and lying Northerly of the Easterly extension of the South line of Lot 4 of said Block 1-A.

AND

Lots 13, 14, and 15, LESS the East 10 feet thereof, Block 2, SECOND AMENDED PLAT OF NORMANDY BEACH, according to the Plat thereof, recorded in Plat Book 16, Page 44, of the Public Records of Miami-Dade County, Florida.

AND

Lot 4, Block 2, SECOND AMENDED PLAT OF NORMANDY BEACH, according to the Plat thereof, recorded in Plat Book 16, Page 44, of the Public Records of Miami-Dade County, Florida.

EXHIBIT "B"

LEGAL DESCRIPTION: Easement Area

A portion of land lying East of Lots 3 and 4, Block 1—A, SECOND AMENDED PLAT OF NORMANDY BEACH, according to the Plat thereof, as recorded in Plat Book 16 at Page 44, of the Public Records of Miami—Dade County, Florida, being more particularly described as follows:

Commence at the Northwest corner of said Lot 3; thence N 86'56'03" E along the North line of said Lot 3 and its Easterly extension thereof for 311.62 feet to the Point of Beginning of the hereinafter described Easement Area; thence continue N 86'56'03" E along said Easterly extension of the North line of Lot 3 for 36.15 feet; thence S 05'35'53" E along the Erosion Control Line of the Atlantic Ocean, according to the plat thereof, as recorded in Plat book 105 at Page 62, of said Public Records of Miami—Dade County, Florida for 100.09 feet; thence S 86'56'03" W along the Easterly extension of the South line of said Lot 4 for 36.62 feet; thence N 07'01'39" W for 15.20 feet; thence N 06'24'13" W for 35.16 feet; thence N 03'16'16" W for 15.17 feet; thence N 02'13'42" W for 20.81 feet; thence N 05'16'05" W for 5.37 feet; thence N 09'09'29" W for 8.43 feet to the Point of Beginning.

SURVEYOR'S NOTES:

- This site lies in Section 35, Township 52 South, Range 42 East, Town of Surfside, Miami-Dade County, Florida.
- Bearings hereon are referred to an assumed value of S 04°25'48" E for the East right of way line
 of Collins Avenue.
- Lands shown hereon were not abstracted for easements and/or rights-of-way of records.
- This is not a "Boundary Survey" but only a graphic depiction of the description shown hereon.
- Dimensions shown hereon are based on Fortin, Leavy, Skiles, sketch #2016-053.

SURVEYOR'S CERTIFICATION:

I hereby certify that this "Sketch of Description" was made under my responsible charge on October 31, 2016, and meets the applicable codes as set forth in the Florida Administrative Code, pursuant to Section 472.027, Florida Statutes.

"Not valid without the signature and the original raised seal of a Florida Licensed Surveyor and Mapper"

FORTIN, LEAVY, SKILES, INC., LB3653

Surveyor and Mapper, LS2853 State of Florida.

Drawn By	MAP
Cad. No.	130345
Ref. Dwg.	2016-053

10/31/16 11:120

Plotted:

LEGAL DESCRIPTION, NOTES & CERTIFICATION

FORTIN, LEAVY, SKILES, INC. CONSULTING ENGINEERS, SURVEYORS & MAPPERS FLORIDA CERTIFICATE OF AUTHORIZATION NUMBER: 00003653 180 Northeast 168th. Street / North Miami Beach, Florida. 33162 Phone: 305-653-4493 / Fax 305-651-7152 / Email fls@flssurvey.com

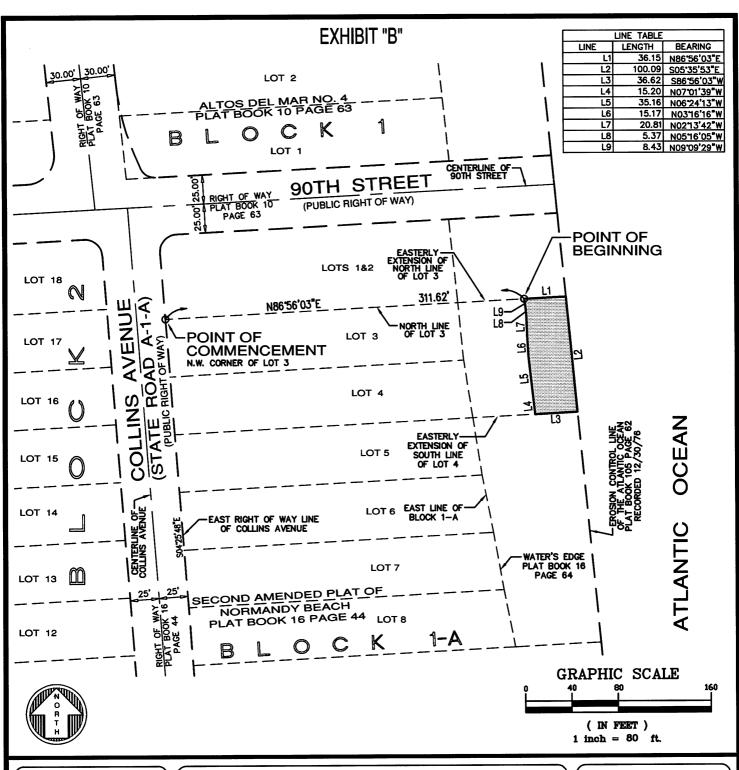
Date 10/31/16


Scale NOT TO SCALE

Job. No. 161331

Dwg. No. 1016-090-1

Sheet 1 of 3

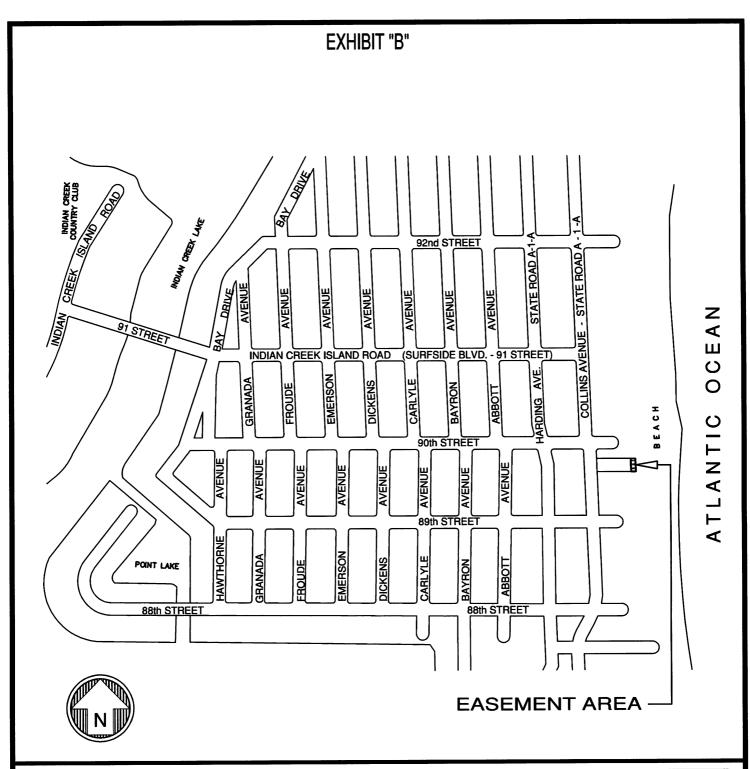




SKETCH OF DESCRIPTION

FORTIN, LEAVY, SKILES, INC. CONSULTING ENGINEERS, SURVEYORS & MAPPERS FLORIDA CERTIFICATE OF AUTHORIZATION NUMBER: 00003653 180 Northeast 168th. Street / North Miami Beach, Florida. 33162 Phone: 305-653-4493 / Fax 305-651-7152 / Email fls@flssurvey.com

Date	10/31/16			
Scale 1"=80'				
Job. No. 161331				
Dwg. No. 1016-090-1				
Sheet	2 of 3			



Drawn By	MAP
Cad. No.	130345
Ref. Dwg.	2016-053
Plotted:	10/31/16 11:12

LOCATION SKETCH

FORTIN, LEAVY, S KILES, INC. CONSULTING ENGINEERS, SURVEYORS & MAPPERS FLORIDA CERTIFICATE OF AUTHORIZATION NUMBER: 00003653 180 Northeast 168th. Street / North Miami Beach, Florida. 33162 Phone: 305-653-4493 / Fax 305-651-7152 / Email fls@flssurvey.com

Date	10	/31	/16	
Scale	NOT	то	SCALE	
Job.				
Dwg.	No. 1	016	-090-	-1
Sheet	3	of	3	

EXHIBIT "C"

LEGAL DESCRIPTION: Hard Pack Area

A portion of land lying East of Lots 3 and 4, Block 1—A, SECOND AMENDED PLAT OF NORMANDY BEACH, according to the Plat thereof, as recorded in Plat Book 16 at Page 44, of the Public Records of Miami—Dade County, Florida, being more particularly described as follows:

Commence at the Northwest corner of said Lot 3; thence N 86'56'03" E along the North line of said Lot 3 and its Easterly extension thereof for 311.62 feet to the Point of Beginning of the hereinafter described Hard Pack Area; thence continue N 86'56'03" E along said Easterly extension of the North line of Lot 3 for 14.24 feet; thence S 05'29'47" E for 33.57 feet; thence S 06'02'00" E for 66.53 feet; thence S 86'56'03" W along the Easterly extension of the South line of said Lot 4 for 15.16 feet; thence N 07'01'39" W for 15.20 feet; thence N 06'24'13" W for 35.16 feet; thence N 03'16'16" W for 15.17 feet; thence N 02'13'42" W for 20.81 feet; thence N 05'16'05" W for 5.37 feet; thence N 09'09'29" W for 8.43 feet to the Point of Beginning.

SURVEYOR'S NOTES:

- This site lies in Section 35, Township 52 South, Range 42 East, Town of Surfside, Miami-Dade County, Florida.
- Bearings hereon are referred to an assumed value of S 04°25'48" E for the East right of way line
 of Collins Avenue.
- Lands shown hereon were not abstracted for easements and/or rights-of-way of records.
- This is not a "Boundary Survey" but only a graphic depiction of the description shown hereon.
- Dimensions shown hereon are based on Fortin, Leavy, Skiles, sketch #2016-053.

SURVEYOR'S CERTIFICATION:

I hereby certify that this "Sketch of Description" was made under my responsible charge on October 31, 2016, and meets the applicable codes as set forth in the Florida Administrative Code, pursuant to Section 472.027, Florida Statutes.

"Not valid without the signature and the original raised seal of a Florida Licensed Surveyor and Mapper"

FORTIN, LEAVY, SKILES, INC., LB3653

By:

Daniel C. Fortin, For The Firm
Surveyor and Mapper, LS2853
State of Florida.

Drawn By	MAP
Cad. No.	130345
Ref. Dwg.	2016-053

10/31/16 11:124

Plotted:

LEGAL DESCRIPTION, NOTES & CERTIFICATION

FORTIN, LEAVY, S KILES, INC. CONSULTING ENGINEERS, SURVEYORS & MAPPERS FLORIDA CERTIFICATE OF AUTHORIZATION NUMBER: 00003653 180 Northeast 168th. Street / North Miami Beach, Florida. 33162 Phone: 305-653-4493 / Fax 305-651-7152 / Email fls@flssurvey.com

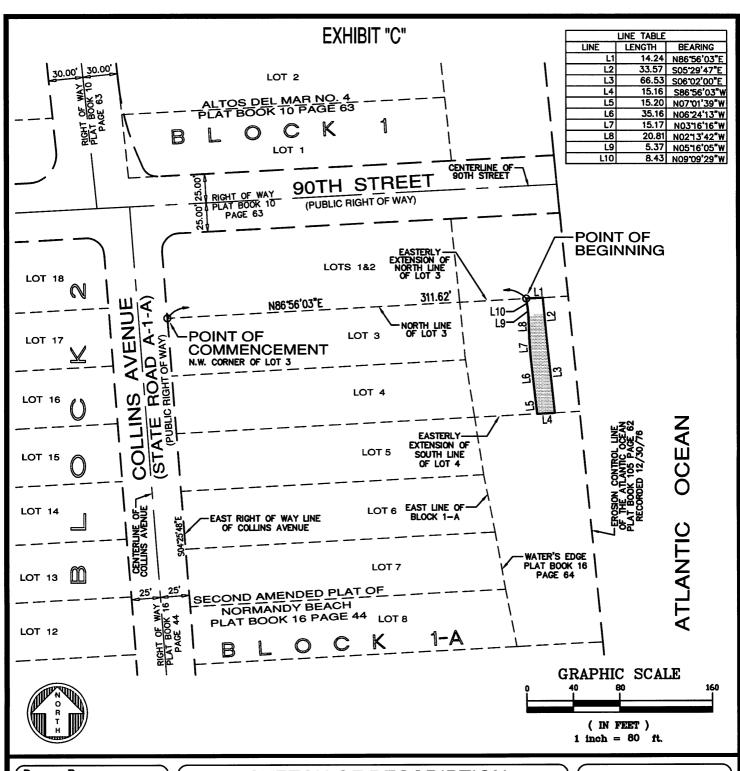
Date 10/31/16


Scale NOT TO SCALE

Job. No. 161331

Dwg. No. 1016-090-2

Sheet 1 of 3

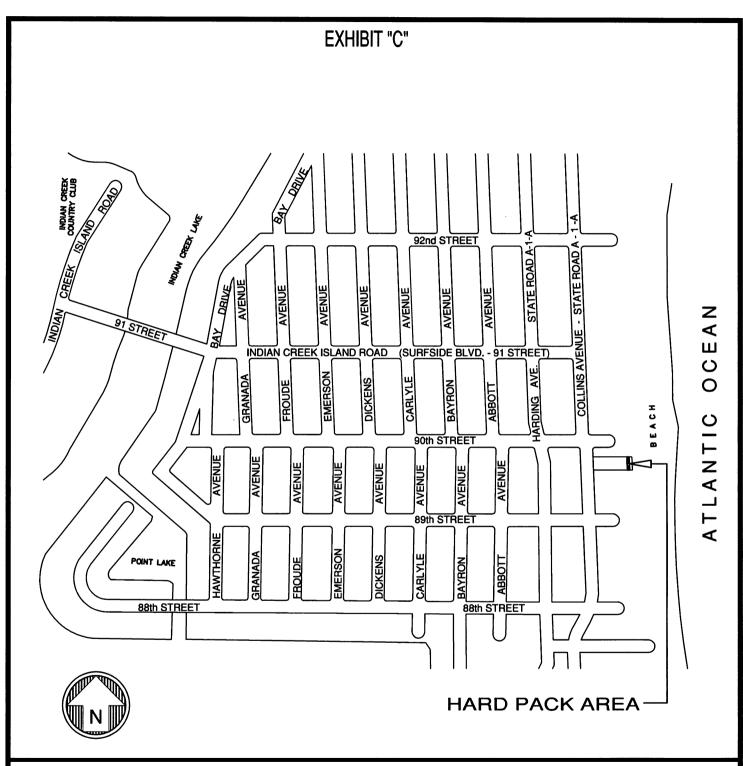




SKETCH OF DESCRIPTION

FORTIN, LEAVY, SKILES, INC. CONSULTING ENGINEERS, SURVEYORS & MAPPERS FLORIDA CERTIFICATE OF AUTHORIZATION NUMBER: 00003653 180 Northeast 168th. Street / North Miami Beach, Florida. 33162 Phone: 305-653-4493 / Fax 305-651-7152 / Email fls@flssurvey.com

Date 10/31/16			
Scale	1"=8	30'	
Job. No	· 161	331	
Dwg. No. 1016-090-2			
Sheet	2 of	3	



Drawn By	MAP
Cad. No.	130345
Ref. Dwg.	2016-053
Plotted:	10/31/16 11:12

LOCATION SKETCH

FORTIN, LEAVY, SKILES, INC. CONSULTING ENGINEERS, SURVEYORS & MAPPERS FLORIDA CERTIFICATE OF AUTHORIZATION NUMBER: 00003653 180 Northeast 168th. Street / North Miami Beach, Florida. 33162 Phone: 305-653-4493 / Fax 305-651-7152 / Email fls@flssurvey.com

Date	10/31/16	
Scale	OT TO	SCALE
Job. N	o 1613	31
Dwg. N	70. 1016-	-090-2
Sheet	3 of	3

SITE PLAN PACKAGE



Town of Surfside Commission Communication

Agenda Date: November 10, 2016

Subject: 9300-9380 Collins Avenue Townhomes

From: Guillermo Olmedillo, Town Manager

Sarah Sinatra Gould, AICP, Town Planner

Table of Contents:

1. Site Plan Report

- 2. Development Impact Committee Report
- 3. Resolution
- 4. Application and Letter of Intent
- 5. Letter Requesting a Commission Date
- 6. Miami Dade Office of Historic Preservation Staff Report
- 7. Traffic Statement and Traffic Engineering Response
- 8. Site Plan Package

REQUEST:

The agent for the applicant, Neisen Kasdin of Akerman, LLP on behalf of the owner, Caton Realty Holdings LLC is proposing a site plan for the construction of 68 townhouse units generally located on the west side of Collins Avenue between 93rd Street and 94th Street with the addresses of 9300-9380 Collins Avenue. There were approximately 100 multifamily units within this property. The units have either already been demolished or will be demolished. The facade of the building at 9340 Collins Avenue will remain to function as the lobby for the townhouses. This building has been designated historic by Miami Dade County. The staff report from the Miami Dade Office of Historic Preservation detailing the conditions of approval from the County is included in this report.

The Development Impact Committee (DIC) met in an open, advertised, televised session on May 23, 2016 to discuss this application. The applicant made proffers to the Town and impacts of the project to the Town were discussed.

The proposed 68 units are three story structures with roof top amenities and forecourts in the fronts of the units. The historic structure will serve as the lobby to the building and a plaque will be affixed to the front of the structure identifying the building as historic.

PLANNING & ZONING BOARD MEETING

The application was heard by the Planning and Zoning Board on July 18, 2016 and it was unanimously recommended for approval by the Board, however, the Board did request that the Applicant meet with neighbors to address their concerns. The neighboring property owners who attended the Planning and Zoning Board meeting expressed concerns over the proposed development. The neighbors had serious concerns about the limitation of air flow due to the building length, the potential of glass reflecting into their properties, the potential of seismic impacts from the construction and numerous additional concerns. The Applicant has met with the neighbors and has offered conditions outlined in the attachment titled "Letter Requesting a Commission Date."

Staff is not aware if the neighbors have accepted these conditions. Further, the applicant has not provided a break or wind tunnel, which is one of the concerns from the neighbors. Lastly, the neighbors have requested a 12 foot tall construction fence. The code limits the height of construction fences to eight feet. Therefore, the applicant shall not exceed the height by eight feet.

STAFF RECOMMENDATION

Recommendation: The proposed project meets the requirements of the Town Code, therefore, Staff recommends approval of the application accepting the conditions of approval proposed in the Resolution.

Budget Impact: The developer has proffered voluntary contributions listed in the attached memo to mitigate off-site impacts. The total contribution is \$131,000.

Growth Impact: The proposed development will have a total of 304,444 gross square feet replacing 81,014 gross square feet that has or will be demolished for an overall increase of 223,430 gross square feet. The maximum density of the property will permit 135 units. The applicant is proposing 68 units, however 100 units were previously existing on this property. Of those units some have already been demolished and the remainder will be demolished during the construction of the townhouses.

Staff Impact: The applicant has funded the review through the cost recovery process and the building permit review will be funded through the building permit fees.

Sarah Sinatra Gould, AICP, Town Planner Guillermo Olmedillo, Town Manager

SITE PLAN REPORT

SITE PLAN INFORMATION:

Address	9300-9380 Collins Avenue
General Location	West side of Collins Avenue between 93 rd and 94 th Streets
Property Size	TOTAL: 2.89 gross acres
Zoning District	H40
Adjacent Zoning Districts	H40 & Municipal to the north, south and west
	H120 to the east
Future Land Use	Moderate Density Residential Tourist and Parking
Density Permitted	58 dwelling units per acre X 2.73 acres = 158 units X 15%(reduction in density based on aggregation)
	TOTAL PERMITTED= 135 dwelling units
Density Proposed	TOTAL PROPOSED: 68 dwelling units
Number of parking spaces	TOTAL Provided: 155 spaces
	TOTAL Required: 155 spaces

ZONING CODE, APPLICABLE REQUIREMENTS

Sec. 90.42

OCO. 30.72		
Minimum Unit Sizes	Minimum Required	Proposed
Two-bedroom	950 square feet	1,695 square feet
Three-bedroom	1150 square feet	1,625 square feet

Sec. 90.43

Maximum Building Heights	Maximum Required	Proposed
H40	40 feet maximum	40 feet

Sec. 90.44

Modification of Height	Maximum P	ermitted	Proposed	Must be of high architectural quality integral to the design of the building
H40	12 ft.	10% of roof area	9.8% of roof 12 feet	The mechanical equipment, rooftop decks and parapet walls meet these criteria.

Sec. 90.45(b)

Minimum Required Setbacks		Proposed
Front (Collins Avenue)	20 ft	20 ft
Side (93 rd and 94 th Streets)	10ft – H40 district	10 ft
Rear	10 ft	10 ft

Sec. 90.47.1 Yards generally, allowable projections

Required	Proposed
Every part of a required yard shall be open to the sky, except ordinary projections of sills, cornices, roof eaves and ornamental features may project not more than 24 inches into any required yard.	Projections not proposed

Sec. 90.49

Lot Standards	Required	Proposed
Minimum Lot width	50 feet	560 Feet
Minimum Pervious area	20%	20%

Sec. 90.50.1(2)

Architecture	Required	Proposed
All elevations for new structures and multi-story additions (additions greater than fifteen (15) feet in height)	Minimum of 10% wall openings including windows, doors or transitional spaces defined by porches, porticoes or colonnades.	Project meets or exceed 10% wall openings
Roof materials are limited as follows:	 a. Clay Tile; or b. White concrete tile; or c. Solid color cement tile which color is impregnated with the same color intensity throughout, provided said color is granted approval by the Design Review Board; d. Architecturally embellished metal if granted approval by the Design Review Board; or e. Other Florida Building Code approved roof material(s) if granted approval by the Design Review Board. 	Roof deck includes a community pool as well as separate roof top terraces for the individual units.

Sec. 90.50.2 (3)

Roof Deck Provisions	Required	Proposed
	a. Maximum 70% of the aggregate roof area;	64 %
Roof Decks are limited to	b. Shall not exceed the maximum roof height required by any abutting property's zoning designation;	40 feet
	c. Minimum setback of 10 feet from the roofline on all sides	10 feet with railing provided

Sec. 90.51(1)

Maximum frontage of buildings	Required	Proposed
H40	For every 75 feet, a minimum 6 foot change in wall plane.	After 75 feet there is a 6 foot horizontal change in wall plane

Sec. 90.61.1

Jec. 90.01.1		
Paving in front and rear yards in H30 & H40 Districts	Required	Proposed
Front setbacks, amount that may be paved with any type of material that is not readily permeable by rainwater and groundwater.	Maximum 50% paved	25%
Front Yard Landscaping	Minimum 30%	57%
Rear Yard Landscaping	Minimum 20%	50%

Sec. 90.67.2

	Required	Proposed
Underground utilities	All utilities including telephone, cable, and electrical systems shall be installed underground.	The lines will be installed underground.

Sec. 90.77(c)

Off-Street Parking	Minimum Required	Proposed
	155 Spaces	155 Spaces

Sec. 90.83

Off-Street Loading	Minimum Required	Proposed
Multifamily building 20,000 – 100,000 square feet	2 space on site	2 spaces

Sec. 90.91

000,000		
Vegetative Provisions	Minimum Required	Proposed
Xeriscape in pervious area	40%	40%

Sec. 90.91.2

Buffers	
Landscape buffer adjacent to streets and abutting properties	Application meets or exceeds all requirements.

Sec. 90.93

Open Space	Application meets or exceeds all requirements.

DEVELOPMENT IMPACT COMMITTEE REPORT

DEVELOPMENT IMPACT COMMITTEE MEETING

The Development Impact Committee (DIC)* met on May 23, 2016 to discuss the application for the 9300-9380 Collins Avenue ("the Project"). The DIC meeting was attended by the following:

Staff Attendees: Guillermo Olmedillo, Town Manager

Joe Kroll, Public Works Director Linda Miller, Town Attorney

Jane Graham, Assistant Town Attorney Nancy Stroud, Consulting Attorney

Melissa Baum, Legal Intern

Sarah Sinatra Gould, Town Planner Bill Tesauro, Landscape Reviewer

Captain Yero, Police

Tim Millan, Parks and Recreation Director

Ross Prieto, Building Official

Duncan Tavares, Director of Tourism, Economic Development &

Community Services

Applicant Attendees:

Menachem Boymelgreen, Owner Neisen Kasdin, Akerman, LLP Matthew Barnes, Akerman, LLP Alfonso Jurado, Arquitectonica Talia Giannone, Arquitectonica

Citizen Attendees (who signed in): None

No additional conditions were suggested as a part of this application.

*NOTE: The DIC meetings are televised on the Town's Channel 77 and are well on the Town's website and posted on Town Hall.

The following proffers were discussed:

- A recorded covenant that states that the landscaping material and designed approved
 per the site plan shall not be modified without a site plan amendment. Materials may be
 changed out due to maintenance, but shall be reinstalled with the same materials per the
 approved site plan.
- 2. The fencing approved on the site plan encroaching into the buffer shall not be modified without a site plan amendment.
- 3. The underground utilities on the approved site plan shall be installed without alternatives. The applicant shall demonstrate the underground utilities will be accommodated in the configuration proposed prior to a foundation permit.
- 4. The applicant shall install a plaque on the exterior of the historic building notifying the public of the historic designated building.

The applicant proposed a \$45,000 contribution to the Town.

RESOLUTION

RESOLUTION NO. 16-Z-0

A RESOLUTION OF THE TOWN COMMISSION OF THE TOWN OF SURFSIDE, FLORIDA, APPROVING A SITE PLAN TO PERMIT THE DEVELOPMENT OF PROPERTY LOCATED ON THE WEST SIDE OF COLLINS AVENUE BETWEEN 93RD STREET AND 94TH STREET WITH THE ADDRESSES OF 9300-9380 COLLINS AVENUE FOR 68 TOWNHOUSE UNITS WITH CONDITIONS OF APPROVAL; PROVIDING FOR A SEVERABILITY CLAUSE AND PROVIDING FOR AN EFFECTIVE DATE.

I. RECITALS.

WHEREAS, CATON REALTY HOLDING, LLC ("Applicant"), Manager of the properties located at 9300, 9316, 9322, 9340, 9348, 9364, 9372, 9380 Collins Avenue, Surfside, FL 33154, with a general location of the west side of Collins Avenue between 93th Street and 94th Street, Surfside, FL, (the "Property") submitted an "Application" on February 17, 2016, requesting site plan approval from the Town of Surfside, Florida for a development of 68 townhouse units on behalf of multiple owners; and

WHEREAS, the Property is currently developed with 100 multifamily units which are proposed to be or have been demolished; and the building façade at 9340 Collins Avenue has been designated as historic by the Miami-Dade County Historic Preservation Board and it will remain and function as the lobby for the townhouse development; and

WHEREAS, plans are on file and may be examined in the Building Department entitled "9300-9380 Collins Avenue," which plans may be modified at public hearing (hereinafter referred to as the "Plans") prepared by Arquitectonica consisting of Plan sheets A0.000, A0.101, A0.102, A0.103, A0.104, A0.105, A0.106, A1.100, A1.101, A1.102, A1.103, A1.104, A1.105, A2,101, A3,101, A4.101, R1.101, R1.102, R1.103, R1.104, R1.105, C-1, C-2, C-3, C-4, C-5, C-6, C-7, C-8, C-9, C-10, C-11, TD-1, L-1, L-2, L-3, L-4, L-5, L-6, L-7, L-8, IRR-1, IRR-2, IRR-3.

Legal Description: See attached Attachment "A" "Legal Description"

ADDRESS: 9300, 9316, 9322, 9340, 9348, 9364, 9372, 9380 Collins Avenue, Surfside, FL 33154

WHEREAS, on May 23, 2016, the Town's Development Impact Committee, after notice posted on the Town's website, met in a televised meeting, reviewed the Application and

made discussed the application and provided guidance to the Applicant regarding the criteria set forth in the Town's Zoning Code; and

WHEREAS, on July 18, 2016, the Planning & Zoning Board, at a duly noticed and televised quasi-judicial public hearing, after reviewing the Application and hearing from its professional staff, the Applicant, and members of the public, considered the requirements of the Town Zoning Code and the Application's consistency with the Town of Surfside Comprehensive Plan and recommended the Application for approval with conditions by the Town Commission; and

WHEREAS, on November 10, 2016, the Town Commission, at a duly noticed and televised quasi-judicial public hearing, reviewed the Application and hearing from its professional staff, the Applicant, and members of the public, and considering the recommendation of the Planning & Zoning Board, the requirements of the Town Zoning Code, the Application's consistency with the Town of Surfside's Comprehensive Plan, and the substantial competent evidence presented at the hearing.

NOW THEREFORE, BE IT RESOLVED BY THE TOWN COMMISSION OF THE TOWN OF SURFSIDE, FLORIDA, APPLICABLE TO APPLICANT, ITS SUCCESSORS AND/OR ASSIGNS, AS FOLLOWS:

II. INCORPORATION OF RECITALS AND FINDINGS OF FACT.

- A. All recitals set forth above are incorporated into the body of this Resolution as if same were fully set forth herein.
- **B.** The Town Commission finds that the proposed Site Plan as conditioned is in compliance with the requirements and criteria set forth in the applicable Town Code and the Comprehensive Plan, and approves the Site Plan with conditions of approval as stated below.

III. APPROVAL AND CONDITIONS OF APPROVAL.

A. The Applicant's request for approval of the site plan, consisting of 68 townhouse units, is granted with conditions.

This approval incorporates the conditions of approval as provided in the staff report from the Miami-Dade Office of Historic Preservation, attached as Attachment "B" hereto and made a part hereof.

- **B.** The following are conditions of approval:
 - 1. A recorded covenant that states that the landscaping material and design approved per the site plan shall not be modified without a site plan amendment. Materials may be changed out due to maintenance, but shall be reinstalled with the same materials per the approved site plan.
 - 2. The aluminum fence parallel to Collins Avenue approved on the site plan encroaching into the buffer shall not be modified without a site plan amendment.
 - 3. The underground utilities on the approved site plan shall be installed per the plans on file and any change requires Town Commission approval.
 - 4. The Applicant shall install a plaque on the exterior of the historic building notifying the public of the historic designated building.
 - 5. Applicant shall meet with the neighboring property owners and provide a place to locate seismic monitors at their neighbors' properties to measure the impact of construction on neighboring properties.
 - 6. Applicant shall provide prominence to the historic building with paint treatments, landscaping and applicable fencing and utilize site triangles to improve the visual exposure of the historic structure.
 - 7. Applicant shall emphasize articulation for the entire façade with the application of a revised contrasting paint scheme.
 - **8.** Applicant shall provide samples of glass, wood and materials to be used in this project prior to the Town Commission meeting.
 - **9.** Applicant shall provide updated perspective renderings which include the project and the location of neighboring properties for the Town Commission meeting.
 - 10. Applicant shall plant the shade trees closer to the sidewalk for the purpose of providing shade.
 - 11. The Planning and Zoning Board recommended the Applicant explore options for air flow from the ocean and through the building length.

- 12. The Applicant offers the following voluntary proffers to the Town, and the Town accepts the proffers, to be paid prior to the issuance of the first building permit:
 - i. Replacement of two police vehicles at \$35,000 each for a total of \$70,000
 - ii. Big Belly Solar trash receptacles, total of \$22,500
 - iii. One new dog station at the Paws Up Dog Park, total of \$8,000
 - iv. The Town may reallocate up to \$30,500 from the voluntary proffers as identified in Condition 12(i-iii) herein to Parks and Recreation or the Community Center
 - v. Applicant proffers an additional \$30,500 to be used for Parks and Recreation or the Community Center

IV. <u>SEVERABILITY CLAUSE</u>.

In the event any portion or section of this Resolution is determined to be invalid, illegal or unconstitutional by a court or agency of competent jurisdiction, such decision shall in no way affect the remaining portions of this Resolution, which shall remain full force and effect.

V. **EFFECTIVE DATE.** This Resolution shall become effective upon adoption.

	PASSED AND ADOPT	ED this	day of	, 2016.	
Motion by					
Second by					
FINAL V	OTE ON ADOPTION				
			ner Daniel Gielch	•	
			ner Michael Karu	kin	
			ner Tina Paul		
		Vice Mayo	r Barry Cohen		
		Mayor Dan	iel Dietch		
		Daniel	Dietch Mayor	· · · · · · · · · · · · · · · · · · ·	

ATTEST:
Sandra Novoa, MMC
Town Clerk
APPROVED AS TO FORM AND LEGAL SUFFICIENCY FOR
THE TOWN OF SURFSIDE ONLY:
Junda Miller
Linda Miller, Town Attorney
STATE OF FLORIDA) COUNTY OF MIAMI-DADE)
I, Sandra Novoa, MMC, Town Clerk of the Town of Surfside, Florida, do hereby certify that the above and foregoing is a true and correct copy of Resolution No.16-Z adopted by the Town Commission at its meeting held on the 10th day of November, 2016.
Issued:
Sandra Novoa, MMC
Town Clerk

Attachment "A"

Legal Description:

LOTS 1 THROUGH 12 AND LOT 19, INCLUSIVE, BLOCK 3, "ALTOS DEL MAR NO 5", ACCORDING TO THE PLAT THEREOF, AS RECORDED IN PLAT BOOK 8, PAGE 92, OR THE PUBLIC RECORDS OF MIAMI/DADE COUNTY, FLORIDA.

ATTACHMENT "B"



miamidade.gov

Regulatory and Economic Resources Department
Office of Historic Preservation
111 NW 1st Street, Mailbox 114 • 12th Floor
Miami, Florida 33128
T 305-375-4958

February 26, 2016

9340 Collins Avenue LLC 3921 Alton Road, Suite 138 Miami Beach, FL 33140

RE: Renovation of Bougainvillea Apartments, Special COA #2016-03-S

Dear Property Owner:

On February 24, 2016, the Miami-Dade County Historic Preservation Board approved the Special Certificate of Appropriateness (COA) application for the renovation and incorporation of Bougainvillea Apartments, located at 9340 Collins Avenue, Surfside, FL, into a new development, provided the following conditions are met:

- The Property Owner shall, in collaboration with County Historic Preservation Staff, produce a high-quality heritage tourism brochure focused on the history of the Town of Surfside, to be completed and available for distribution prior to the final Certificate of Occupancy of the development.
- 2. The Property owner shall provide a publically accessible gallery and interpretive exhibit space, either within the 9340 building or at another suitable, publically accessible space within the Town, including Town Hall or the Community Center. Exhibits shall include historical photographs, memorabilia, timelines, and other materials to adequately educate residents and visitors on Surfside's history and development. Property Owner shall collaborate with County Historic Preservation Staff as to the content of the exhibit.
- 3. If any discrepancy exists between the plans and the elevations or renderings, actual construction shall defer to the plans.
- Project layout shall provide a minimum of 8 feet, and preferably 10 feet, between the outermost north and south edges of the historic structure and the enclosed forecourts/patios.

The Miami-Dade County Office of Historic Preservation thanks you for your submittal of the required COA application. COA approvals are valid for one year. If the work approved in this COA has not begun by February 24, 2017, contact our office to apply for an extension. Please do not hesitate to contact us with any additional questions.

Sincerely.

Historic Preservation Planner

Miami-Dade County

Cc: Mr. Matthew A. Barnes, AICP, Akerman LLP Sarah Sinatra Gould, Town Planner, Surfside





OFFICE OF HISTORIC AND ARCHAEOLOGICAL RESOURCES 111 NW 1" STREET, MAILBOX 695 MIAMI, FL 33128 (305) 375-4958

APPLICATION FOR A

CERTIFICATE OF APPROPRIATENESS (COA)

For Historically Designated Properties, or Properties within Historic Districts

I. PROPERTY INFORMATION INFORMACIO	ÓN DE LA PROPIEDAD			
ADDRESS (Direction) 9340 Collins Avenue	CITY ZIP			
(Dirección) 9340 Collins Avenue	(Ciudad) Surfside (Zip) 33154			
SITE DESIGNATION NAME (if applicable)_Bougain	nvillea Apartments			
(Nombre del Edificio)	Fig. proc. p			
DISTRICT NAME (if applicable) not applicable				
(Nombre del Distrito)	/ <u>G</u>			
FOLIO NUMBER 14 2225 006 0260	[LTJ] FEB 24 2016			
FOLIO NUMBER 14-2235-006-0260 (Numero de Folio)	Office of Historic Preportrality			
,	Authorized Signature Prescription			
II. APPLICANT INFORMATION INFORMACI	ÓN DEL SOLICITANTE			
THE PROPERTY OF THE PROPERTY O	ON DEL SOLICITATIVE			
NAME OF OWNER 9340 Collins Ave, LLC	PHONE (teléfono) 786-802-7980			
(Nombre de Dueño)				
ADDRESS 3921 Alton Road, Suite 138 EMAII	<u>.</u>			
(Dirección) Miami Beach, FL 33140 (correo	electrónico) mboymelgreen@gmail.com			
NAME OF APPLICANT (if other than owner)				
(Nombre del Solicitante)Akerman, LLP - Neisen Kasdin				
CONTACT PHONE EMAIL (Teléfono) 105-374-5600 neisen.kasdin@akerman.com				
APPLICANT IS:OWNERRENTER/LEAS				
(Sollcitante es:) (Dueño) (Inquilino)	(Contratista) (Representante legal)			
FOR OFFICE USE ONLY				
Solamente por uso de oficina				
APPLICATION# 2016-03-5 DATE RECEIVED 2/8/16 STAFF INTIALS SEC				
("R" for Regular, "S" for Special)				
APPROVED APPROVAL DATE V/CY/10				
DENIED APPROVED WITH CONDITIONS BOARD DATE 2/24/16				
(see attached conditions sheet)				



OFFICE OF HISTORIC AND ARCHAEOLOGICAL RESOURCES
111 NW 1^M STREET, MAILBOX 695
MIAMI, FL 33128
(305) 375-4958

III. PROJECT TYPE TIPO DE PROYECTO					
PLEASE CHECK ALL (Por favor marque todos q					
X New Construc	tion (construcción nueva)	Paint (pIntura)			
Restoration/R	ehabilitation (restouración)	Repairing Existing (reparación)			
X Relocation/M	oving a Structure (traslado)	Landscaping (areas verdes)			
Demolition (de	molición)	Interior Work Only (Unicamente el interior)			
Excavation/ Ground Distur	bing Activities (excavación)				
Please describe in the removal or rej current structure. A	IV. PROJECT DESCRIPTION DESCRIPCIÓN DE PROYECTO Please describe in detail the proposed project, including any new construction, demolition, the removal or replacement of existing materials, and all other proposed changes to the current structure. Attach an additional sheet if necessary. Por favor describa el proyecto en detalle. Adjuntar pagina adicional si es necesario. Por favor describir el proyecto en ingles.				
See enclosed cover letter.					
Control of the Contro					
CHECK ANY STRUCTURAL SYSTEMS OR ELEMENTS THAT WILL BE AFFECTED BY THIS PROJECT: Marque el sistema estructural o componente que sera afectado por este proyecto:					
X Roof (techo)	X Foundation (cimiento)	X Steps or Stairways (escaleras)			
X Windows (ventanas)	Porches or Porte Coche (portal 6 porche)	ère X Painting/Finishes (pinturo/acabado)			
X Doors (puertas)	Siding/Stucco/Façade (entablado de exteriores)	Work X Walls/Structural (pared óestructura)			
Page 2 of 3		MD-OHAR COA APPLICATION 8/2011			



OFFICE OF HISTORIC AND ARCHAEOLOGICAL RESOURCES
111 NW 1" STREET, MAILBOX 695
MIAMI, FL 33128
(305) 375-4958

V. CHECKLIST OF REQUIRED ATTACHMENTS

NOTE: ALL APPLICATIONS MUST BE ACCOMPANIED BY AT LEAST ONE COLOR PHOTO OF THE BUILDING

PAINTING YOUR BUILDING Color photos of each side of the building Sample Paint Chips of Desired Colors
NEW FENCING/WALLS/POOL/LANDSCAPING Site plan showing exact location(s) of fence, wall, pool or proposed landscaping Elevation drawings of fence, including height dimensions Color photographs of where fence, pool or landscaping is to go Description of landscaping, including type and placement (if applicable)
NEW WINDOWS OR DOORS A color photo of each side of the house An existing elevation of each side of the house that will have doors or windows replaced Elevations showing proposed changes. Be sure to draw the window configurations exactly as they will appear, include all proposed mullions Manufacturer's brochure or a catalog picture of the requested window or door and NOA #
NEW ROOF Color photos of the front of the building and existing roof Manufacturer's brochure of requested roof showing color and material and NOA #
RENOVATIONS/ADDITIONS or NEW CONSTRUCTION Color photos of each side of the building Site plan Landscape plan, including documentation of any proposed tree removal (if applicable) Elevations of all affected facades showing Existing Conditions (11"x17" set of plans) Elevations of all affected facades with Proposed Modifications or Additions (11"x17" set) Floor Plans Manufacturer's brochure or catalog pictures of any new or replacement materials being used in project
VI. OWNER ATTESTATION I certify to the best of my knowledge that all the information provided within this application is correct and accurately portrays the proposed project.
Signature of Applicant (If other than owner) 02/02/2016 Date (Fecho) Date (Fecho)
(Firmo del Solicitante)

APPLICATION AND LETTER OF INTENT

t, i	And the second of	****
	LEEDY TO STATE	a.
⊱~: U1	(4	S.A.
LL.	ė L	94 AT
ÛĽ.	eons ab ende	(A)
<u>8</u>	Ø Ü	537



DRB Meeting	/ 20
Application / Plans Due	// 20

TOWN OF SURFSIDE

MULTI-FAMILY AND NON-RESIDENTIAL SITE-PLAN APPLICATION

complete submittal includes all items on the "Multifamily and Non-Residential Site-Plan Application Submission Checklist" document as well as completing this application in full. The owner and agent must sign the application with the appropriate supplemental documentation attached. Please print legibly in ink or type on this application form.

on this application form.				
PROJECT INFORMATION				
OWNER'S NAME	Caton Realty Holdings, LLC. See Exhibit A for additional ownership information			
PHONE / FAX	786-802-7980			
AGENT'S NAME	Neisen Kasdin, Akerman LLP			
ADDRESS	987 SE 7th Street, 10th Floor, Miami, FL 33131			
PHONE / FAX	305-374-5600 / 305-374-5095			
PROPERTY ADDRESS	9380, 9372, 9364, 9348, 9340, 9322, 9316 and 9300 Collins Avenue			
ZONING CATEGORY	H40			
DESCRIPTION OF	demolition of all existing improvements, construction of 3-story residential building			
PROPOSED WORK	see enclosed letter of intent for further details			
INTERNAL USE ONLY				
Date Submitted	Project Number			
Report Completed	Date			
Fee Paid	\$			
ZONING STANDARDS	Required Provided			
Plot Size				
Setbacks (F/R/S)				
Lot Coverage	Management of the second of th			
Height /				
Pervious Area				
num	02/11/16 M 2/11/16 DATE SIGNATURE OF AGENT DATE			
SIGNATURE OF OWNER	DATE SIGNATURE OF AGENT DATE			



TOWN OF SURFSIDE MULTI-FAMILY AND NON-RESIDENTIAL SITE-PLAN APPLICATION PLANNING AND ZONING BOARD Rules and Procedures (June 2002)

The Planning and Zoning Board shall generally meet the last Thursday of each month at 7:00 pm. at Town Hall.

Plans and completed applications (including all supporting documentation) must be submitted to the Building Department at least 21 days prior to the meeting, with the payment of applicable fees (example: \$200.00 for Plan Review for Zoning), at which time they will be considered. Incomplete plans and applications will not be processed.

The applicant or duly authorized agent (per ownership affidavit) must be present at the meeting. If there are no applications for consideration by the Planning and Zoning Board, the monthly meeting may be cancelled at the discretion of the Chairman of the Board.

Please advise the name of the Representative wh	o will attend the hearing on behalf of this application:
Neisen Kasdin	
NAME OF REPRESENTATIVE	DATE



TOWN OF SURFSIDE SUBMISSION CHECKLIST MULTI-FAMILY AND NON-RESIDENTIAL SITE-PLAN APPLICATION

	Project Name	Project Number
	IBMITTAL REQUIREMENTS FOR REVIEW: Completed "Multi-Family and Non-Residentia	l Site Plan Application" form
	Application fee: \$12,000 made out to "Town of	of Surfside"
	Ownership Affidavit	
	Recent photographs of the subject property a visible from the street (to be provided prior to	nd all abutting, diagonal and fronting properties Design Review Board Meeting)
•	and sealed One (1) CD, with site plan in PDF format, or o	complete design development drawings signed other common windows based format. ing - Fifteen (15) reduced sized sets (11" x 17"
	 designations of use Building separations Vehicular circulation system for cars, bicy indication of connection to public rights-of Location of all parking and loading areas All adjacent rights-of-way, with indication of 	-to-section corners otal floor area with dimensions to lot lines, and cles, and other required vehicle types, with -way of ultimate right-of-way line, center line, width, ersections, street light poles, and other utility s within three hundred fifty (350) feet of
Con	•	



- Gross acreage covered by the property excluding road easements and rights-of-way, if any
- Number of dwelling units and density for residential uses only
- o Square footage of ground covered by buildings or structures and designation of use.
- Required number of parking spaces
- o Number of parking spaces provided
- o Pervious, impervious and paved surface, in square footage and percentage
- □ Site Plan location sketch, including section, township, and range, showing adjacent property owners
- □ Geometry of all paved areas including centerlines, dimensions, radii, and elevations
- Location of trash and garbage disposal system and provisions for accessibility to garbage trucks
- Loading areas and provisions for accessibility to vehicles of the required type
- □ Areas for emergency vehicles and fire engines, and provisions for accessibility to vehicles of the required type
- Number of sets required shall be determined by Town Staff.
- Other such information as required by the Town.
- Survey. A survey less than one (1) year old (including owner's affidavit that no changes have occurred since the date of the survey). The survey shall be prepared by a Florida registered land surveyor, certified as to meeting the requirements of the applicable Section of the Florida Administrative Code, reflecting existing natural features, such as topography, vegetation, existing paving, existing structures, and water bodies
- ☐ Landscape Plan and Irrigation Plan

Please show / provide the following:

- □ landscape calculations (required and provided)
- existing tree survey with indication of existing native vegetation that will be preserved
- proposed and existing landscaping
- ☐ Lighting Plan

Please show / provide the following:

- photometric measurements
- □ Lighting details and spillage onto adjacent properties and rights-of-way
- ☐ Sign Plan for all signs which will be on site

Please show / provide the following:

- Show dimensioned locations and mounting details of signs on building elevations and locations of signs on site plan
- □ Note colors, materials, lighting and dimensions
- □ Show dimensions and square footages (proposed and existing)
- □ Identify materials and colors background, trim/border, and copy
- Show fonts and graphics
- ☐ Pavement markings and traffic signing plan
- ☐ Schematic water and sewer plan

Please show / provide the following:

□ Location and size of all mains and lift stations

Page 2 of 3

Town of Surfside – Submission Checklist – Multi-family and Non-Residential Site Plan Application



Cont.

Ч	Paving and drainage plans
	Please show / provide the following:
	□ location of all drainage features and retention areas, if any
	Architectural Elevations (Minimum scale of 1/8" = 1')
	Please show / provide the following:
	 Separate elevations of all sides of existing and proposed buildings with all dimensions, including height.
	□ Label exterior materials, color, texture and trim, roof material, Roof color and pitch, windows, doors, screens, skylights and all exposed mechanical equipment and
	screening
	 Provide color elevations, showing all material finishes, textures and landscaping for all elevations of the proposed building(s) and structure(s), which should include at a
	minimum:
	All exterior materials, colors and finishes, keyed to samples provided
	Roof slopes and materials including specifications and color Detail of decays windows assessed as a second color.
	Detail of doors, windows, garage doors Dimonoione of structure (s), being the windth, and length.
	Dimensions of structure(s) - height, width, and length Deale railing stairs details including materials, salars, finishes, and descretive details.
	 Deck, railing, stairs details including materials, colors, finishes, and decorative details Exposed foundation treatment
	Gutters and eaves
	O Guiller's and eaves
	Provide samples of colors and/or materials mounted on a display board (to be provided prior to Design Review Board Meeting)
_	Such additional data, maps, plans, or statements as the Town may require to fully describe and evaluate the particular proposed plan

Exhibit "A"
Property Ownership Information

Property Owner	Address	Folio
9380 Collins Ave LLC	9380 Collins Ave	14-2235-006-0300
The Gross Group LLC	9372 Collins Ave	14-2235-006-0290
The Gross Group LLC	9364 Collins Ave	14-2235-006-0280
The Gross Group LLC	9348 Collins Ave	14-2235-006-0270
9340 Collins Ave LLC	9340 Collins Ave	14-2235-006-0260
9316 Collins Avenue LLC	9322 Collins Ave	14-2235-006-0250
9316 Collins Avenue LLC	9316 Collins Ave	14-2235-006-0240
9348 Collins Avenue LLC	9300 Collins Ave	14-2235-006-0220

I, Mercichen Boyne Germ, am over the age of 21 and otherwise am sui juris, and being duly sworn, allege and state:

- I am a Manager of Caton Realty Holdings, LLC.
- Caton Realty Holdings, LLC is the Manager of 9380 Collins Ave, LLC.
- 9380 Collins Ave, LLC is the owner of the real property located at 9380 Collins Avenue.
- 9380 Collins Avenue is further identified by the Miami-Dade County Property Appraisers Office by Folio Number 14-2235-006-0300 (the "Property").
- I understand that Caton Realty Holdings, LLC is submitting an application to the Town of Surfside for approval of plans to redevelop the Property.
- I hereby authorize Caton Realty Holdings, LLC and its designees, to take the steps necessary to obtain the development approvals for the Property in accordance with said plans.

FURTHER AFFIANT SAYETH NAUGHT.
signature
Menachen Boynoglern, Manager of Caton Realty Holdings, LLC
STATE OF FL COUNTY OF Dade
The foregoing instrument was acknowledged before me by 2/11/16. who is personally known to me or has produced as identification.
My commission expires <u>No√, 3, 2019</u> Notary Public, State of

I, Menachen Boympighton, am over the age of 21 and otherwise am sui juris, and being duly sworn, allege and state:

- I am a Manager of Caton Realty Holdings, LLC.
- Caton Realty Holdings, LLC is the Manager of The Gross Group, LLC.
- The Gross Group, LLC is the owner of the real property located at 9372, 9364 and 9348 Collins Avenue.
- 9372, 9364 and 9348 Collins Avenue are further identified by the Miami-Dade County Property Appraisers Office by Folio Numbers 14-2235-006-0290, 14-2235-006-0280 and 14-2235-006-0270, respectively (the "Properties").
- I understand that Caton Realty Holdings, LLC is submitting an application to the Town of Surfside for approval of plans to redevelop the Properties.
- I hereby authorize Caton Realty Holdings, LLC and its designees, to take the steps necessary to obtain the development approvals for the Properties in accordance with said plans.

FURTHER AFFIANT SAYETH NAUGHT.
signature
MINACLIM Boymflace, Manager of Caton Realty Holdings, LLC
STATE OFCOUNTY OFCOUNTY OF
The foregoing instrument was acknowledged before me by who is personally known to me or has produced as identification.
My commission expires <u>NOV ເ 3 ເ ວັດ ເ</u> Notary Public, State of

I, Menchen Solme Gleen, am over the age of 21 and otherwise am sui juris, and being duly sworn, allege and state:

- I am a Manager of Caton Realty Holdings, LLC.
- Caton Realty Holdings, LLC is the Manager of 9340 Collins Ave, LLC.
- 9340 Collins Ave, LLC is the owner of the real property located at 9340 Collins Avenue.
- 9340 Collins Avenue is further identified by the Miami-Dade County Property Appraisers Office by Folio Number 14-2235-006-0260 (the "Property").
- I understand that Caton Realty Holdings, LLC is submitting an application to the Town of Surfside for approval of plans to redevelop the Property.
- I hereby authorize Caton Realty Holdings, LLC and its designees, to take the steps necessary to obtain the development approvals for the Property in accordance with said plans.

bara piano.		
FURTHER AFFIANT SAYETH NAUGHT.		
gignatura		
signature		
Menager of Car	ton Realty Holdings,	LLC
STATE OF <u>FL</u> COUNTY OF <u>Dade</u>		
	owledged before lly known to me or	me by has produced
My commission expires Nov. 3, 2019	Notary Publi	c, State of
		10 mil 201 1 CC

I, <u>Menachen Boyue 1917</u>, am over the age of 21 and otherwise am sui juris, and being duly sworn, allege and state:

- I am a Manager of Caton Realty Holdings, LLC.
- Caton Realty Holdings, LLC is the Manager of 9348 Collins Ave, LLC.
- 9348 Collins Ave, LLC is the owner of the real property located at 9348 Collins Avenue.
- 9348 Collins Avenue is further identified by the Miami-Dade County Property Appraisers Office by Folio Number 14-2235-006-0220 (the "Property").
- I understand that Caton Realty Holdings, LLC is submitting an application to the Town of Surfside for approval of plans to redevelop the Property.
- I hereby authorize Caton Realty Holdings, LLC and its designees, to take the steps necessary to obtain the development approvals for the Property in accordance with said plans.

FURTHER AFFIANT SAYETH NAUGHT.				
signature				
nenachem Boyneygeen, Manager of Cato	on Realty Hol	dings, LL	С	
COUNTY OF Doce				
The foregoing instrument was acknow who is personall as identification.	vledged l y known to		me ıs produ	by aced
My commission expires NOV13, 3014	Notary	Public,	State	of

I, Minchem Boyme of 1 and otherwise am sui juris, and being duly sworn, allege and state:

- I am a Manager of 9316 Collins Avenue, LLC.
- 9316 Collins Ave, LLC is the owner of the real property located at 9322 and 9316 Collins Avenue.
- 9322 and 9316 Collins Avenue are further identified by the Miami-Dade County Property Appraisers Office by Folio Number 14-2235-006-0250 and 14-2235-006-0240 (the "Properties").
- I understand that Caton Realty Holdings, LLC is submitting an application to the Town of Surfside for approval of plans to redevelop the Properties.
- I hereby authorize Caton Realty Holdings, LLC and its designees, to take the steps necessary to obtain the development approvals for the Properties in accordance with said plans.

FURTHER AFFIANT SAYETH NAUGHT.	
mmn f	
signature	
Menachen Boy my free, Manager of 9316 Collins Avenue, LI	_C
COUNTY OF Dade	
The foregoing instrument was acknowledged before 2-11-16, who is personally known to me or as identification.	me by
My commission expires $\frac{NoV_{1}3}{2}$ Notary Public	e, State of

CATON REALTY HOLDINGS LLC 0210004545# DOLLARS Security Features Details on Back 1008

3



Akerman LLP
One Southeast Third Avenue
Suite 2500
Miami, FL 33131-1714
Tel: 305.374.5600
Fax: 305.374.5095

February 12, 2016

Guillermo Olmedillo Town Manager Town of Surfside 9293 Harding Avenue Surfside, FL 33154

RE: Site plan review for a proposed project at 9300 – 9380 Collins Avenue

Dear Mr. Olmedillo,

Our firm represents Caton Realty Holdings, LLC (the "Applicant"), the controlling corporate entity of the various companies (see Exhibit "A" of the enclosed site plan application) that own the properties which span from 93rd to 94th Streets (9300 – 9380 Collins Avenue) facing Collins Avenue, located in Surfside (the "Property").

The proposed building will be three (3) stories tall and contain 68 units, with parking provided below grade. The number of units is less than half of the permitted density under Surfside zoning regulations. The units are aimed at families – the proposed project will provide larger units than what is typically now built in new multifamily buildings.

Until recently, with the demolition of some of the buildings on the Property, the Property had 101 multifamily units. Therefore, in addition to being planned for less than half of the allowable density, the proposed project will reduce actual density by 33 units – a 32 percent reduction.

Furthermore, the prior and existing building on the Property had six (6) separate curb cuts onto Collins Avenue, including a few 90-degree parking spaces that back out directly onto Collins Avenue. The proposed project will eliminate all of the curb cuts on Collins Avenue and consolidate all vehicular access on to 93rd Street, thus greatly improving traffic flow, safety and the pedestrian environment on Collins Avenue and appropriately moving traffic on to the side street.

The reduction of the number of units on the Property will also translate to a reduction in traffic. The number of vehicular trips is projected to fall by 31 percent for daily trips and PM peak hour trips and to fall by 28 percent for AM peak hour trips. In terms of real numbers, the daily vehicular trips is expected to decrease by 211 trips per day.

In 2014, the Historic Preservation Board ("HPB") of Miami-Dade County designated the front portion, facing Collins Avenue, of the previously existing Bougainvillea Apartments at 9340

Collins Avenue as a historic site. The remainder of the structure was not designated as a historic site and the preceding owner of the Property received a certificate of appropriateness to demolish the non-designated portion of the Bougainvillea Apartments and demolition has been completed.

The designated façade will serve as the lobby for the proposed building. Located near the middle of the block, the designated façade will provide a visual focal point and organizing element for the proposed building which spans the length of the entire block. The juxtaposition of the historic façade, with its Streamline Moderne style of curving forms and long horizontal lines, against the proposed architecture that is based off of rectangular shapes, provides a visually interesting focal point and an affirmation of the significance of the preceding historic architectural style of the Bougainvillea Apartments.

The proposed building complies with recent changes to the Surfside zoning regulations, which now require buildings in this zoning district to have "forecourts" along the front façade in order to break up the mass of longer buildings. In fact, the proposed building has taken advantage of the forecourt requirement to place two forecourts on both sides of the designated façade, providing greater views to and visual prominence of the designated façade.

All of the major features of the designated façade will be kept intact, including the eyebrows, the grid pattern above the upper corner windows, the rectangular concrete block vents, the portholes and the vertical fluting. The existing metal railings on the east facing façade are proposed to be matched with silver colored aluminum railings. Also, a glass railing is proposed to be added to the top of the historic façade because the roof of the historic building will be used as an outdoor terrace. The glass railing will extend one-foot above the top of the historic façade. The existing color scheme of the designated façade, which is not original, is proposed to be changed to a neutral, off-white color to be consistent with the color scheme of the proposed building.

We believe the proposed project will provide much needed family sized, multifamily residential units in Surfside and will increase the functionality and safety of Collins Avenue for both pedestrians and motorists. It also incorporates the historic façade in a way that is respectful to the significance of the Bougainvillea Apartments and serves as a centerpiece for the proposed project. We look forward to working with your professional staff during the review of the proposed project.

11/1/1

Neisen O. Kasdin

DAVID PLUMMER & ASSOCIATES

TRANSPORTATION • CIVIL • STRUCTURAL • ENVIRONMENTA

1750 PONCE DE LEON BOULEVARD, CORAL GABLES, FLORIDA 33134 305 447-0900 ● FAX: 305 444-4986 ● EMAIL: DPA@DPLUMMER.COM

January 11, 2016

Mr. Mendy Boymelgreen Caton Owner, LLC 3921 Alton Road, Suite 138 Miami Beach, FL 33140 646.319.9882 MBoymelgreen@gmail.com

RE: Surfside Site Trip Generation Analysis-#15242

Dear Mr. Boymelgreen,

DPA has conducted a trip generation analysis for your proposed project. The project is located on the west side of Collins Avenue between 93rd and 94th Street in Surfside, Florida. The site is currently occupied by a series of residential buildings totaling 101 units. The project is proposing a new residential building with 68 residential units. It should be noted that the maximum of units allowed under the current zoning (H40) is 144 units.

Since the proposed project will reduce the number of residential units, we have completed the trip generation comparison between existing uses of the site and the proposed use. The project trip generation was based on the rates/equations published by the Institute of Transportation Engineers (ITE) <u>Trip Generation Manual</u>, 9th Edition. Trip generation calculations were performed for typical weekday daily, AM and PM peak hour of the adjacent street for the proposed development. See Attachment 1 for the project trip generation worksheets. The trip generation for the project is summarized in Exhibit 1.

The site currently consists of eight residential buildings on individual properties, totaling 101 units. Trip generation calculations were performed for typical weekday daily, AM and PM peak hour of the adjacent street for each existing properties. The existing trip generation was also based on the rates/equations published by the Institute of Transportation Engineers (ITE) <u>Trip Generation Manual</u>, 9th Edition. Attachment 1 also includes the existing trip generation worksheets. The trip generation for the existing uses is summarized in Exhibit 2.

Exhibit 1
Project Trip Generation

Proposed ITE Land Use	Number	TAXO TROUT		M Peak ehicle T		した。1955年最後の1958年	Peak I hicle T	
Designation	ation of Units	Volume	In	Out	Total	In	Out	Total
Residential Condominiums/Townhouse Land Use Code: 230	68 Units	460	6	32	38	29	15	44
Total Proposed Vehicle	Trips	460	6	32	38	29	15	44

Source: ITE <u>Trip Generation</u>, 9th Edition

Exhibit 2
Existing Trip Generation

Existing ITE Land Use Designation	Number	Daily Two-way	Aľ	M Peak ehicle I			[Peak] hicle T	The second secon
Apartment Land Use Code: 220	of Units	Volume	In	Out	Total	In .	Out	Total
9380 Collins Avenue	8 Units	53	1	3	4	3	2	5
9372 Collins Avenue	13 Units	86	1	6	7	5	3	8
9364 Collins Avenue	9 Units	60	1.	4	5	4	2	6
9348 Collins Avenue	9 Units	60	1	4	5	4	2	6
9340 Collins Avenue	13 Units	86	1	6	7	5	3	8
9332 Collins Avenue	8 Units	53	1	3	4	3	2	5
9316 Collins Avenue	17 Units	113	2	7	9	7	4	11
9300 Collins Avenue	24 Units	160	2	10	12	10	5	15
Total Units	101 Units	(71	10	42	<i>5</i> 2	41	22	<i>C</i> 4
Total Existing Vehicle	Trips	671	10	43	53	41	23	64

Source: ITE Trip Generation, 9th Edition

The results of the analysis show that the proposed residential building will generate 460 daily trips and a total of 38 and 44 vehicle trips during morning and afternoon peak hours respectively. The existing uses generate 671 daily trips and a total of 53 and 64 vehicle trips during morning and afternoon peak hours respectively. The trip generation comparison is summarized in Exhibit 3.

Exhibit 3
Trip Generation Comparison

Land Use Designation	Daily Two-way	AM Peak Hour Vehicle Trips			PM Peak Hour Vehicle Trips		
	Volume	In	Out	Total	In	Out	Total
Proposed Uses	460	6	32	38	29	15	44
Existing Uses	-671	-10	-43	-53	-41	-23	-64
Vehicle Trips Reduction	-211	-4	-11	-15	-12	-8	-20

Source: ITE Trip Generation, 9th Edition

This calculation resulted in a reduction of 211 daily trips and a reduction of 15 and 20 trips during the AM and PM peak hours respectively. This represents a 31% reduction in daily trips, a 28% reduction in AM peak trips, and a 31% reduction in PM peak trips. Therefore, traffic impacts associated with the proposed development can be considered *de minimis*.

Furthermore, the project proposes to reduce the number of driveway curb cuts along Collins Avenue. Currently there are six separate curb cuts on the west side of Collins Avenue along the site. Since the project proposes all project trips to access the site on 93rd Street, there would be no proposed curb cuts on Collins Avenue. Also, there are approximately twelve existing parking spaces that back out directly onto Collins Avenue creating an unsafe condition. The proposed site will not include these parking spaces. The removal of curb cuts and of the parking spaces provides for safer driving conditions and improves traffic operations on the adjacent roadway.

We stand ready to provide any support needed for this project. Should you have any questions or comments, please call me at (305) 447-0900.

Sincerely,

Juan Espinosa, PE

Vice-President – Transportation

Attachment

ATTACHMENT 1

Summary of Multi-Use Trip Generation Average Weekday Driveway Volumes (Unadjusted for Internal Trips)

Project: Surfside Site 15242

Phase:

Open Date:

Analysis Date: 1/7/2016

Description: Proposed

	24 Hour Two-Way	AM Pk	Hour	.PM Pk	Hour
ITE:Land Use	Volume	Enter	Exit	Enter	Exit
230: Residential Condominium / Townhouse 68 Dwelling Units [E]	460	6	32	29	15
Total Driveway Volume	460	6	32	29	15
Total Peak Hour Pass-By Trips		0	0	0	0
Total Peak Hour Vol. Added to Adjacent	Streets	6	32	29	15

Note: A zero indicates no data available. Source: Institute of Transportation Engineers Trip Generation Manual, 9th Edition, 2012

Summary of Multi-Use Trip Generation Average Weekday Driveway Volumes (Unadjusted for Internal Trips)

Project: Surfside Site 15242

Open Date: Phase: Analysis Date: 1/7/2016

Description: Existing Use Lot 1 9380

	24 Hour Two-Way	AM Pk	Hour	PM Pk	Hour
ITE:Land Use	Volume	Enter	Exit	Enter	Exit
220: Apartments 8 Dwelling Units [R]	53	1	3	3	2
Total Driveway Volume	53	1	3	3	2
Total Peak Hour Pass-By Trips		. 0	0	0	0
Total Peak Hour Vol. Added to Adjacent	Streets	1	3	3	2

Note: A zero indicates no data available. Source: Institute of Transportation Engineers Trip Generation Manual, 9th Edition, 2012

Summary of Multi-Use Trip Generation Average Weekday Driveway Volumes (Unadjusted for Internal Trips)

Project: Surfside Site 15242

Phase:

Open Date:

Analysis Date: 1/7/2016

Description: Existing Use_Lot 2_9372

TE:Land Use	24 Hour Two-Way Volume	AM Pk Enter		PM Pk Enter	Hour Exit
20: Apartments 13 Dwelling Units [R]	86	1	6	5	3
Total Driveway Volume	86	. 1	6	5	3
Total Peak Hour Pass-By Trips		0	0	0	C
Total Peak Hour Vol. Added to Adjac	ent Streets	1	6	5	3

Note: A zero indicates no data available. Source: Institute of Transportation Engineers Trip Generation Manual, 9th Edition, 2012

Summary of Multi-Use Trip Generation Average Weekday Driveway Volumes (Unadjusted for Internal Trips)

Project: Surfside Site 15242

Phase:

Open Date:

Analysis Date: 1/7/2016

Description: Existing Use Lot 3 9364

E:Land Use	24 Hour Two-Way Volume	AM Pk Enter	•	PM Pk Enter	
0: Apartments 9 Dwelling Units [R]	. 60	1	4	4	2
Total Driveway Volume	60	1	4	4	. 2
Total Peak Hour Pass-By Trips		0	0	0	0
Total Peak Hour Vol. Added to Adjac	ent Streets	1	4	4	2

Note: A zero indicates no data available. Source: Institute of Transportation Engineers Trip Generation Manual, 9th Edition, 2012

Summary of Multi-Use Trip Generation Average Weekday Driveway Volumes (Unadjusted for Internal Trips)

Project: Surfside Site 15242

Open Date: Phase: Analysis Date: 1/7/2016

Description: Existing Use_Lot 4_9348

	24 Hour	AM Pk Hour		PM Pk Hour		
E:Land Use	Two-Way Volume	Enter	Exit	Enter	Exit	
0: Apartments 9 Dwelling Units [R]	60	1	4	. 4	2	
Total Driveway Volume	60	1	4	. 4	2	
Total Peak Hour Pass-By Trips		0	0	0	(
Total Peak Hour Vol. Added to Adjacer	nt Streets	1	4	4	2	

Note: A zero indicates no data available. Source: Institute of Transportation Engineers
Trip Generation Manual, 9th Edition, 2012

Summary of Multi-Use Trip Generation Average Weekday Driveway Volumes (Unadjusted for Internal Trips)

Project: Surfside Site 15242

Phase:

Open Date:

Analysis Date: 1/7/2016

Description: Existing Use_Lot 5_9340

ITE:Land Use	24 Hour Two-Way Volume	AM Pk Enter	Hour Exit	PM Pk Enter	Hour Exit
220: Apartments 13 Dwelling Units [R]	. 86	1	6	5	3
Total Driveway Volume	86	1	6	5 .	3
Total Peak Hour Pass-By Trips		0	0	0	0
Total Peak Hour Vol. Added to Adjace	ent Streets	1	6	5	3

Note: A zero indicates no data available. Source: Institute of Transportation Engineers

Trip Generation Manual, 9th Edition, 2012

Summary of Multi-Use Trip Generation Average Weekday Driveway Volumes (Unadjusted for Internal Trips)

Project: Surfside Site 15242

Phase:

Open Date:

Analysis Date: 1/7/2016

Description: Existing Use_Lot 6_9332

	24 Hour Two-Way	AM Pk Hour		PM Pk Hour		
:Land Use	Volume	Enter	Exit	Enter	Exit	
: Apartments 8 Dwelling Units [R]	53	1	3	3	2	
Total Driveway Volume	53	1	3	3	. 2	
Total Driveway Volume Total Peak Hour Pass-By Trips	53	1 0	3	3 0		

Note: A zero indicates no data available. Source: Institute of Transportation Engineers Trip Generation Manual, 9th Edition, 2012

Summary of Multi-Use Trip Generation Average Weekday Driveway Volumes (Unadjusted for Internal Trips)

Project: Surfside Site 15242

Phase:

Open Date:

Analysis Date: 1/7/2016

Description: Existing Use_Lot 7_9316

ITE:Land Use	24 Hour Two-Way Volume	AM Pk Enter		PM Pk Enter	Hour Exit
220: Apartments 17 Dwelling Units [R]	113	2	7	7	4
Total Driveway Volume	113	2	7	Ż	4
Total Peak Hour Pass-By Trips		0	0	0	0
Total Peak Hour Vol. Added to Adjac	ent Streets	2	7	7	4

Note: A zero indicates no data available. Source: Institute of Transportation Engineers Trip Generation Manual, 9th Edition, 2012

Summary of Multi-Use Trip Generation Average Weekday Driveway Volumes (Unadjusted for Internal Trips)

Project: Surfside Site 15242

Phase:

Open Date:

Analysis Date: 1/7/2016

Description: Existing Use Lot 8 9300

	24 Hour Two-Way	AM Pk	Hour	PM Pk	Hour
ITE:Land Use	Volume	Enter	Exit	Enter	Exit
220: Apartments 24 Dwelling Units [R]	160	2	10	10	5
Total Driveway Volume	160	2	1.0	10	5
Total Peak Hour Pass-By Trips		0	0.	0	0
Total Peak Hour Vol. Added to Adjacen	t Streets.	2	10	10	5

Note: A zero indicates no data available.

Source: Institute of Transportation Engineers
Trip Generation Manual, 9th Edition, 2012

Project: Surfside Site 15242

Open Date: Phase: Analysis Date: 1/7/2016

Description: ALL Existing Uses

	24 Hour	AM Pk	Hour	PM Pk	Hour
ITE:Land Use	Two-Way Volume	Enter	Exit	Enter	Exit
220: Apartments	53	1	3	3	2
8 Dwelling Units [R]					
220: Apartments	86	1	6	5	3
13 Dwelling Units [R] 220: Apartments 9 Dwelling Units [R]	60	1	4	4	2
220: Apartments	60	1	4	4	2
9 Dwelling Units [R]		<u></u>	-	1	2
220: Apartments	86	1	6	5	3
13 Dwelling Units [R]	•				
220: Apartments	53	1	3	3	2
8 Dwelling Units [R]					
220: Apartments	113	2	7	7	4
17 Dwelling Units [R]					
220: Apartments	160	2	10	10	5
24 Dwelling Units [R]					
Total Driveway Volume	671	10	43	41	23
Total Peak Hour Pass-By Trips		. 0	0	0	0
Total Peak Hour Vol. Added to Adjacent	Streets	10	43	41	23

Note: A zero indicates no data available. Source: Institute of Transportation Engineers Trip Generation Manual, 9th Edition, 2012

MIAMI DADE OFFICE OF HISTORIC PRESERVATION STAFF REPORT



Regulatory and Economic Resources Department Office of Historic Preservation

111 NW 1st Street, Mailbox 114 • 12th Floor Miami, Florida 33128 T 305-375-4958

February 26, 2016

9340 Collins Avenue LLC 3921 Alton Road, Suite 138 Miami Beach, FL 33140

RE: Renovation of Bougainvillea Apartments, Special COA #2016-03-S

Dear Property Owner:

On February 24, 2016, the Miami-Dade County Historic Preservation Board approved the Special Certificate of Appropriateness (COA) application for the renovation and incorporation of Bougainvillea Apartments, located at 9340 Collins Avenue, Surfside, FL, into a new development, provided the following conditions are met:

- 1. The Property Owner shall, in collaboration with County Historic Preservation Staff, produce a high-quality heritage tourism brochure focused on the history of the Town of Surfside, to be completed and available for distribution prior to the final Certificate of Occupancy of the development.
- 2. The Property owner shall provide a publically accessible gallery and interpretive exhibit space, either within the 9340 building or at another suitable, publically accessible space within the Town, including Town Hall or the Community Center. Exhibits shall include historical photographs, memorabilia, timelines, and other materials to adequately educate residents and visitors on Surfside's history and development. Property Owner shall collaborate with County Historic Preservation Staff as to the content of the exhibit.
- 3. If any discrepancy exists between the plans and the elevations or renderings, actual construction shall defer to the plans.
- 4. Project layout shall provide a minimum of 8 feet, and preferably 10 feet, between the outermost north and south edges of the historic structure and the enclosed forecourts/patios.

The Miami-Dade County Office of Historic Preservation thanks you for your submittal of the required COA application. COA approvals are valid for one year. If the work approved in this COA has not begun by February 24, 2017, contact our office to apply for an extension. Please do not hesitate to contact us with any additional questions.

ivering Excellence Every

Sincerely,

Cc:

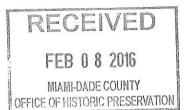
Sarah K. Cody

Historic Preservation Planner

Miami-Dade County

Mr. Matthew A. Barnes, AICP, Akerman LLP Sarah Sinatra Gould, Town Planner, Surfside





OFFICE OF HISTORIC AND ARCHAEOLOGICAL RESOURCES 111 NW 1st STREET, MAILBOX 695 MIAMI, FL 33128 (305) 375-4958

APPLICATION FOR A

CERTIFICATE OF APPROPRIATENESS (COA)

For Historically Designated Properties, or Properties within Historic Districts

I. PROPERTY INFORMATION	INFORMACIÓN DE LA PROF	PIEDAD	
ADDRESS	CITY		ZIP
(Dirección) 9340 Collins Avenue	(Ciudad)_S	Surfside	(Zip) 33154
SITE DESIGNATION NAME (if applicable (Nombre del Edificio)	e)_ Bougainvillea Apar	tments	
DISTRICT NAME (if applicable) not ap	plicable	Wr. C.	M M R I D I
(Nombre del Distrito)		FEB	24 2016
FOLIO NUMBER 14-2235-006-0260		Miami	Dado County
(Numero de Folio)		Office of Hi Authorized Signat	storic Preseryation
		Addionzed Signat	are William
II. APPLICANT INFORMATION	I INFORMACIÓN DEL SOLICI	ITANITE	0
All Licari in Oniviation	INFORMACION DEL SOLICI	TANTE	
NAME OF OWNER 9340 Collins Ave, I	LC PI	HONE (teléfono) 7	86-802-7980
(Nombre de Dueno)			
ADDRESS 3921 Alton Road, Suite 138 (Dirección) Miami Beach, FL 33140	EMAIL (correo electrónico)	mboymelgreen@)gmail.com
NAME OF APPLICANT (if other than ov (Nombre del Solicitante)	vner) Akerman, LLP -	· Neisen Kasdin	
CONTACT PHONE (Teléfono) 305-374-5600	EMAIL n	neisen.kasdin@a	akerman.com
		CONTRACTOR _ ontratista)	X LEGAL AGENT (Representante legal)
, , , , , , , , , , , , , , , , , , , ,	3.73	soci-ani-200350900000€	**************************************
	R OFFICE USE ONLY plamente por uso de oficina		
APPLICATION# 2016-03-5 DATE	RECEIVED V/8/16	STAFF INT	IALS SKC
("R" for Regular, "S" for Special)			
APPROVED	APPROVA	AL DATE	0 1/10
DENIED APPROVED WITH CONDITIONS	BOARD D	DATE 2/24/	16
(see attached conditions sheet)	SOAND		



OFFICE OF HISTORIC AND ARCHAEOLOGICAL RESOURCES 111 NW 1st STREET, MAILBOX 695 MIAMI, FL 33128 (305) 375-4958

III. PROJECT	TYPE TIPO DE PROYECTO	
PLEASE CHECK ALL (Por favor marque todos		
X New Construc	ction (construcción nueva)	Paint (pintura)
Restoration/F	Rehabilitation (restauración)	Repairing Existing (reparación)
X Relocation/M	loving a Structure (traslado)	Landscaping (areas verdes)
Demolition (de	emolición)	Interior Work Only (Unicamente el interior)
	rbing Activities (excavación)	
Please describe in the removal or re current structure.	placement of existing materials, Attach an additional sheet if necess	ding any new construction, demolition, and all other proposed changes to the
See enclosed co	ver letter.	
(i		
20		
	TURAL SYSTEMS OR ELEMENTS THA tural o componente que sera afectado por esta	AT WILL BE AFFECTED BY THIS PROJECT: e proyecto:
X Roof (techo)	X Foundation (cimiento)	X Steps or Stairways (escaleras)
X Windows (ventanas)	Porches or Porte Cochère (portal ó porche)	_X Painting/Finishes (pintura/acabado)
X Doors (puertas)	X Siding/Stucco/Façade Wor	k <u>X</u> Walls/Structural (pared óestructura)



OFFICE OF HISTORIC AND ARCHAEOLOGICAL RESOURCES 111 NW 1st STREET, MAILBOX 695 MIAMI, FL 33128 (305) 375-4958

V. CHECKLIST OF REQUIRED ATTACHMENTS

NOTE: ALL APPLICATIONS MUST BE ACCOMPANIED BY AT LEAST ONE COLOR PHOTO OF THE BUILDING

PAINTING YOUR BUILDING Color photos of each side of the building
Sample Paint Chips of Desired Colors
NEW FENCING/WALLS/POOL/LANDSCAPING Site plan showing exact location(s) of fence, wall, pool or proposed landscaping Elevation drawings of fence, including height dimensions Color photographs of where fence, pool or landscaping is to go Description of landscaping, including type and placement (if applicable)
NEW WINDOWS OR DOORS
A color photo of each side of the house
 An existing elevation of each side of the house that will have doors or windows replaced Elevations showing proposed changes. Be sure to draw the window configurations exactly as they will appear, include all proposed mullions
Manufacturer's brochure or a catalog picture of the requested window or door and NOA #
NEW ROOF Color photos of the front of the building and existing roof Manufacturer's brochure of requested roof showing color and material and NOA #
RENOVATIONS/ADDITIONS or NEW CONSTRUCTION
Color photos of each side of the building
Site plan
Landscape plan, including documentation of any proposed tree removal (if applicable)
Elevations of all affected facades showing Existing Conditions (11"x17" set of plans)
Elevations of all affected facades with Proposed Modifications or Additions (11"x17" set) Floor Plans
Manufacturer's brochure or catalog pictures of any new or replacement materials being
used in project
VI. OWNER ATTESTATION
I certify to the best of my knowledge that all the information provided within this application is correct and accurately portrays the proposed project.
\mathcal{U}_{a}
02/02/2016
Signature of Oviner (Firma del Dueño) Date (Fecha)
2/03/16
Signature of Applicant (if other than owner) (Firma del Solicitante) Date (Fecha)

TRAFFIC STATEMENT AND TRAFFIC ENGINEERING RESPONSE

DAVID PLUMMER & ASSOCIATES

TRANSPORTATION • CIVIL • STRUCTURAL • ENVIRONMENTAL

1750 PONCE DE LEON BOULEVARD, CORAL GABLES, FLORIDA 33134 305 447-0900 • FAX: 305 444-4986 • EMAIL: DPA@DPLUMMER.COM

January 11, 2016

Mr. Mendy Boymelgreen Caton Owner, LLC 3921 Alton Road, Suite 138 Miami Beach, FL 33140 646.319.9882 MBoymelgreen@gmail.com

RE: Surfside Site Trip Generation Analysis-#15242

Dear Mr. Boymelgreen,

DPA has conducted a trip generation analysis for your proposed project. The project is located on the west side of Collins Avenue between 93rd and 94th Street in Surfside, Florida. The site is currently occupied by a series of residential buildings totaling 101 units. The project is proposing a new residential building with 68 residential units. It should be noted that the maximum of units allowed under the current zoning (H40) is 144 units.

Since the proposed project will reduce the number of residential units, we have completed the trip generation comparison between existing uses of the site and the proposed use. The project trip generation was based on the rates/equations published by the Institute of Transportation Engineers (ITE) Trip Generation Manual, 9th Edition. Trip generation calculations were performed for typical weekday daily, AM and PM peak hour of the adjacent street for the proposed development. See Attachment 1 for the project trip generation worksheets. The trip generation for the project is summarized in Exhibit 1.

The site currently consists of eight residential buildings on individual properties, totaling 101 units. Trip generation calculations were performed for typical weekday daily, AM and PM peak hour of the adjacent street for each existing properties. The existing trip generation was also based on the rates/equations published by the Institute of Transportation Engineers (ITE) <u>Trip Generation Manual</u>, 9th Edition. Attachment 1 also includes the existing trip generation worksheets. The trip generation for the existing uses is summarized in Exhibit 2.

Exhibit 1
Project Trip Generation

Proposed ITE Land Use Designation		Daily Two-way Volume	, y	ehicle]	Hour rips Total	Уe	hicle T	rips
Residential Condominiums/Townhouse Land Use Code: 230	68 Units	460	6	32	38	29	15	44
Total Proposed Vehicle	Trips	460	6	32	38	29	15	44

Source: ITE Trip Generation, 9th Edition

Exhibit 2
Existing Trip Generation

Existing ITE Land Use Designation	Number	Daily				- A	Peak l hicle T	2000年,1962年1967年1
Apartment Land Use Code: 220	of Units	Two-way Volume	In	Out	Total	In	Out	Total
9380 Collins Avenue	8 Units	53	1	3	4	3	2	5
9372 Collins Avenue	13 Units	86	1	6	7	- 5	3	8
9364 Collins Avenue	9 Units	60	1	4	5	4	2	6
9348 Collins Avenue	9 Units	60	1	4	5	4	2	6
9340 Collins Avenue	13 Units	86	1	6	7	5	3	8
9332 Collins Avenue	8 Units	53	1	3	4	3	2	5
9316 Collins Avenue	17 Units	113	2	7	9	7	4	11
9300 Collins Avenue	24 Units	160	2	10	12	10	5	15
Total Units	101 Units	671	10	42	52	41	22	64
Total Existing Vehicle	Trips	671	10	43	53	41	23	64

Source: ITE Trip Generation, 9th Edition

The results of the analysis show that the proposed residential building will generate 460 daily trips and a total of 38 and 44 vehicle trips during morning and afternoon peak hours respectively. The existing uses generate 671 daily trips and a total of 53 and 64 vehicle trips during morning and afternoon peak hours respectively. The trip generation comparison is summarized in Exhibit 3.

Exhibit 3
Trip Generation Comparison

Land Use Designation	Daily Two-way	An V	T Peak I ehicle T	Hour rips		Peak I hicle T	
		În	Out	Total	In	Out	Total
Proposed Uses	460	6	32	38	29	15	44
Existing Uses	-671	-10	-43	-53	-41	-23	-64
Vehicle Trips Reduction	-211	-4	-11	-15	-12	-8	-20

Source: ITE Trip Generation, 9th Edition

This calculation resulted in a reduction of 211 daily trips and a reduction of 15 and 20 trips during the AM and PM peak hours respectively. This represents a 31% reduction in daily trips, a 28% reduction in AM peak trips, and a 31% reduction in PM peak trips. Therefore, traffic impacts associated with the proposed development can be considered *de minimis*.

Furthermore, the project proposes to reduce the number of driveway curb cuts along Collins Avenue. Currently there are six separate curb cuts on the west side of Collins Avenue along the site. Since the project proposes all project trips to access the site on 93rd Street, there would be no proposed curb cuts on Collins Avenue. Also, there are approximately twelve existing parking spaces that back out directly onto Collins Avenue creating an unsafe condition. The proposed site will not include these parking spaces. The removal of curb cuts and of the parking spaces provides for safer driving conditions and improves traffic operations on the adjacent roadway.

We stand ready to provide any support needed for this project. Should you have any questions or comments, please call me at (305) 447-0900.

Sincerely

Juan Espinosa, PE

Vice-President – Transportation

Attachment

ATTACHMENT 1

Project: Surfside Site 15242

Description: Proposed

Phase:

Open Date:

Analysis Date: 1/7/2016

	24 Hour Two-Way	AM Pk	Hour	PM Pk Hour		
TE:Land Use	Volume	Enter	Exit	Enter	Exit	
30: Residential Condominium / Townhouse 68 Dwelling Units [E]	460	6	32	29	15	
				20	15	
Total Driveway Volume	460	6	32	29	10	
Total Driveway Volume Total Peak Hour Pass-By Trips	460	6 0	32 0	0	0	

Note: A zero indicates no data available. Source: Institute of Transportation Engineers

Trip Generation Manual, 9th Edition, 2012

Project: Surfside Site 15242

Open Date:

Phase:

Analysis Date: 1/7/2016

Description: Existing Use_Lot 1 9380

	24 Hour Two-Way	AM Pk	Hour	PM Pk Hou		
E:Land Use	Volume	Enter	Exit	Enter	Exit	
20: Apartments 8 Dwelling Units [R]	53	1	3	3	2	
Total Driveway Volume	53	1	3	3	2	
Total Driveway Volume Total Peak Hour Pass-By Trips	53	1	3	3	2	

Note: A zero indicates no data available. Source: Institute of Transportation Engineers Trip Generation Manual, 9th Edition, 2012

Project: Surfside Site 15242

Open Date:

Phase:

Analysis Date: 1/7/2016

Description: Existing Use Lot 2 9372

	24 Hour Two-Way	AM Pk	Hour	PM Pk Hou		
TE:Land Use	Volume	Enter	Exit	Enter	Exit	
20: Apartments 13 Dwelling Units [R]	86	1	6	5	3	
Total Driveway Volume	86	1	6	5	3	
Total Peak Hour Pass-By Trips		0	0	0	0	
Total Peak Hour Vol. Added to Adjac	ent Streets	1	6	5	3	

Note: A zero indicates no data available. Source: Institute of Transportation Engineers

Trip Generation Manual, 9th Edition, 2012

Project: Surfside Site 15242

Open Date:

Phase:

Analysis Date: 1/7/2016

Description: Existing Use_Lot 3_9364

•	24 Hour Two-Way	AM Pk	Hour	PM Pk	Hour
TE:Land Use	Volume	Enter	Exit	Enter	Exit
20: Apartments 9 Dwelling Units [R]	. 60	1	4	4	2
Total Driveway Volume	60	1	4	4	2
Total Peak Hour Pass-By Trips		0	0	0	0
Total Peak Hour Vol. Added to Adjac	cent Streets	1	4	4	2

Note: A zero indicates no data available. Source: Institute of Transportation Engineers Trip Generation Manual, 9th Edition, 2012

Project: Surfside Site 15242

Open Date: Phase: Analysis Date: 1/7/2016

Description: Existing Use Lot 4 9348

	24 Hour Two-Way	AM Pk	Hour	PM Pk	Hour
TE:Land Use	Volume	Enter	Exit	Enter	Exit
20: Apartments 9 Dwelling Units [R]	60	1	4	. 4	2
Total Driveway Volume	60	1	4	4	2
Total Peak Hour Pass-By Trips		0	0	0	0
Total Peak Hour Vol. Added to Adjac	ent Streets	1	4	4	2

Note: A zero indicates no data available. Source: Institute of Transportation Engineers Trip Generation Manual, 9th Edition, 2012

Project: Surfside Site 15242 Open Date:

Phase: Analysis Date: 1/7/2016

Description: Existing Use_Lot 5_9340

	24 Hour Two-Way	AM Pk	Hour	PM Pk	Hour
:Land Use	Volume	Enter	Exit	Enter	Exit
: Apartments 13 Dwelling Units [R]	. 86	1	6	5	3
Total Driveway Volume	86	1	6	5	3
Total Peak Hour Pass-By Trips		0	0	0	C
		1	6	5	3

Note: A zero indicates no data available. Source: Institute of Transportation Engineers Trip Generation Manual, 9th Edition, 2012

Project: Surfside Site 15242

Open Date:

Phase:

Analysis Date: 1/7/2016

Description: Existing Use_Lot 6_9332

	24 Hour Two-Way	AM Pk Hour		PM Pk Hou		
:Land Use	Volume	Enter	Exit	Enter	Exit	
: Apartments 8 Dwelling Units [R]	53	1	3	3	2	
Total Driveway Volume	53	1	3	3	. 2	
Total Driveway Volume Total Peak Hour Pass-By Trips	53	1	3	3	. 2	

Note: A zero indicates no data available. Source: Institute of Transportation Engineers Trip Generation Manual, 9th Edition, 2012

Project: Surfside Site 15242

Open Date:

Phase:

Analysis Date: 1/7/2016

Description: Existing Use_Lot 7_9316

TE I and I a	24 Hour Two-Way Volume	AM Pk Enter		PM Pk Enter	
TE:Land Use	Volume	Firet	EXIC	Pucer	EXIC
220: Apartments 17 Dwelling Units [R]	113	2	7	7	4
Total Driveway Volume	113	2	7	Ż	4
Total Peak Hour Pass-By Trips		0	0	0	0
Total Peak Hour Vol. Added to Adjacent Streets		2	7	7	4

Note: A zero indicates no data available. Source: Institute of Transportation Engineers

Trip Generation Manual, 9th Edition, 2012

Project: Surfside Site 15242

Open Date:

Phase:

Analysis Date: 1/7/2016

Description: Existing Use_Lot 8_9300

	24 Hour Two-Way	AM Pk Hour		PM Pk Hour	
E:Land Use	Volume	Enter	Exit	Enter	Exit
0: Apartments 24 Dwelling Units [R]	160	2	10	10	5
Total Driveway Volume	160	2	10	10	5
Total Peak Hour Pass-By Trips		0	0	0	C
Total Peak Hour Vol. Added to Adjacent Streets		2	10	10	5

Note: A zero indicates no data available. Source: Institute of Transportation Engineers

Trip Generation Manual, 9th Edition, 2012

Project: Surfside Site 15242 Open Date:

Phase: Analysis Date: 1/7/2016

Description: ALL Existing Uses

ITE:Land Use	24 Hour Two-Way	AM Pk Hour		PM Pk Hour		
	Volume	Enter	Exit	Enter	Exit	
220: Apartments	53	1	3	3	2	
<pre>8 Dwelling Units [R] 220: Apartments 13 Dwelling Units [R]</pre>	86	1	6	5	3	
220: Apartments 9 Dwelling Units [R]	60	1	4	4	2	
220: Apartments 9 Dwelling Units [R]	60	1	4	4	2	
220: Apartments 13 Dwelling Units [R]	. 86	1	6	5	3	
220: Apartments 8 Dwelling Units [R]	53	1	3	3	2	
220: Apartments 17 Dwelling Units [R]	113	2	7	7	4	
220: Apartments 24 Dwelling Units [R]	160	2	10	10	5	
Total Driveway Volume	671	10	43	41	23	
Total Peak Hour Pass-By Trips		0	0	0	0	
Total Peak Hour Vol. Added to Adjace	nt Streets	10	43	41	23	

Note: A zero indicates no data available. Source: Institute of Transportation Engineers Trip Generation Manual, 9th Edition, 2012

SITE PLAN PACKAGE