

TOWN OF SURFSIDE DESIGN REVIEW BOARD AND PLANNING AND ZONING BOARD

AGENDA OCTOBER 27, 2016 6:00 PM

Town Hall Commission Chambers – 9293 Harding Ave., 2nd Floor Surfside, Florida 33154

Any person who received compensation, remuneration or expenses for conducting lobbying activities is required to register as a lobbyist with the Town Clerk prior to engaging in lobbying activities per Town Code Sec. 2-235. "Lobbyist" specifically includes the principal, as defined in this section, as well as any agent, officer or employee of a principal, regardless of whether such lobbying activities fall within the normal scope of employment of such agent, officer or employee. The term "lobbyist" specifically excludes any person who only appears as a representative of a not-for-profit corporation or entity (such as charitable organization, a trade association or trade union), without special compensation or reimbursement for the appearance, whether direct, indirect, or contingent, to express support or opposition to any item.

Per Miami Dade County Fire Marshal, the Commission Chambers has a maximum capacity of 99 people. Once reached this capacity, people will be asked to watch the meeting from the first floor.

DESIGN REVIEW BOARD

- 1. CALL TO ORDER
- 2. ROLL CALL
- 3. APPROVAL OF MINUTES: September 29, 2016
- 4. DESIGN REVIEW BOARD APPLICATIONS:

A. Request of the Owner of Property located at 9348 Abbott Avenue. The applicant is proposing to enclose an existing screened in patio.

B. Request of the Owner of Property located at 9257 Dickens Avenue.

The applicant is proposing the construction of a new two story single-family residence.

C. Request of the Owner of Property located at 9528 Bay Drive.

The applicant is proposing the construction of an additional garage and a gate in the front of their single-family residence. The applicant's plans also show a trellis in the front and rear and a new driveway.

5. DISCUSSION ITEM:

A. Architectural Significant Buildings on H120 Zoned Lots

6. QUASI-JUDICIAL APPLICATION:

Please be advised that the following items on the Agenda are Quasi-Judicial in nature. If you wish to object or comment upon an item, please complete a Public Speaker's Card indicating the Agenda item number on which you would like to comment. You must be sworn in before addressing the Board and you may be subject to cross-examination. If you refuse to submit to cross-examination, the Board will not consider your comments in its final deliberation. Please also disclose any Ex-Parte communications you may have had with any Board member. Board members must also do the same.

A. 8955 COLLINS AVENUE and 8926 COLLINS AVENUE and 8943 HARDING AVENUE

A RESOLUTION OF THE TOWN OF SURFSIDE, FLORIDA, PLANNING AND ZONING BOARD; RECOMMENDING APPROVAL OF A SITE PLAN APPLICATION, PURSUANT TO SECTION 90-41 ET SEQ. OF THE ZONING CODE TO PERMIT THE DEVELOPMENT OF PROPERTY LOCATED ON THE EAST AND WEST SIDES OF COLLINS AVENUE WITH THE ADDRESSES OF 8955 COLLINS AVENUE AND 8926 COLLINS AVENUE AND 8943 HARDING AVENUE FOR 16 CONDOMINIUM UNITS AND A PARKING STRUCTURE AND RECREATIONAL AMENITIES WITH CONDITIONS OF APPROVAL; PROVIDING FOR A SEVERABILITY CLAUSE AND PROVIDING FOR AN EFFECTIVE DATE.

7. ADJOURNMENT.

PLANNING AND ZONING BOARD

AGENDA OCTOBER 27, 2016 6:00 PM

- 1. CALL TO ORDER
- 2. ROLL CALL
- 3. APPROVAL OF MINUTES: September 29, 2016
- 4. QUASI-JUDICIAL APPLICATION:

Please be advised that the following items on the Agenda are Quasi-Judicial in nature. If you wish to object or comment upon an item, please complete a Public Speaker's Card indicating the Agenda item number on which you would like to comment. You must be sworn in before addressing the Board and you may be subject to cross-examination. If you refuse to submit to cross-examination, the Board will not consider your comments in its final deliberation. Please also disclose any Ex-Parte communications you may have had with any Board member. Board members must also do the same.

A. 8955 COLLINS AVENUE and 8926 COLLINS AVENUE and 8943 HARDING AVENUE

A RESOLUTION OF THE TOWN OF SURFSIDE, FLORIDA, PLANNING AND ZONING BOARD; RECOMMENDING APPROVAL OF A SITE PLAN APPLICATION, PURSUANT TO SECTION 90-41 ET SEQ. OF THE ZONING CODE TO PERMIT THE DEVELOPMENT OF PROPERTY LOCATED ON THE EAST AND WEST SIDES OF COLLINS AVENUE WITH THE ADDRESSES OF 8955 COLLINS AVENUE AND 8926 COLLINS AVENUE AND 8943 HARDING AVENUE FOR 16 CONDOMINIUM UNITS AND A PARKING STRUCTURE AND RECREATIONAL AMENITIES WITH CONDITIONS OF APPROVAL; PROVIDING FOR A SEVERABILITY CLAUSE AND PROVIDING FOR AN EFFECTIVE DATE.

5. DISCUSSION ITEMS:

- 1. Commission Liaison Update Commissioner Daniel Gielchinsky
- 2. Notice for demolition of houses
- 3. Future Agenda items

6. ADJOURNMENT.

THIS MEETING IS OPEN TO THE PUBLIC. IN ACCORDANCE WITH THE AMERICANS WITH DISABILITIES ACT OF 1990, ALL PERSONS WHO ARE DISABLED AND NEED SPECIAL ACCOMMODATIONS TO PARTICIPATE IN THIS MEETING BECAUSE OF THAT DISABILITY SHOULD CONTACT THE OFFICE OF THE TOWN CLERK AT 305-861-4863 EXT. 226 NO LATER THAN FOUR DAYS PRIOR TO SUCH PROCEEDING. IN ACCORDANCE WITH THE PROVISIONS OF SECTION 286.0105, FLORIDA STATUTES, ANYONE WISHING TO APPEAL ANY DECISION MADE BY THE TOWN OF SURFSIDE COMMISSION, WITH RESPECT TO ANY MATTER CONSIDERED AT THIS MEETING OR HEARING, WILL NEED A RECORD OF THE PROCEEDINGS AND FOR SUCH PURPOSE, MAY NEED TO ENSURE THAT A VERBATIM RECORD OF THE PROCEEDINGS IS MADE WHICH RECORD SHALL INCLUDE THE TESTIMONY AND EVIDENCE UPON WHICH THE APPEAL IS TO BE BASED. AGENDA ITEMS MAY BE VIEWED AT THE OFFICE OF THE TOWN CLERK, TOWN OF SURFSIDE TOWN HALL, 9293 HARDING AVENUE. ANYONE WISHING TO OBTAIN A COPY OF ANY AGENDA ITEM SHOULD CONTACT THE TOWN CLERK AT 305-861-4863.

TWO OR MORE MEMBERS OF TOWN COMMISSION OR OTHER TOWN BOARDS MAY ATTEND <u>AND PARTICIPATE</u> AT THIS MEETING. THESE MEETINGS MAY BE CONDUCTED BY MEANS OF OR IN CONJUNCTION WITH COMMUNICATIONS MEDIA TECHNOLOGY, SPECIFICALLY, A TELEPHONE CONFERENCE CALL. THE LOCATION 9293 HARDING AVENUE, SURFSIDE, FL 33154, WHICH IS OPEN TO THE PUBLIC, SHALL SERVE AS AN ACCESS POINT FOR SUCH COMMUNICATION.



TOWN OF SURFSIDE DESIGN REVIEW BOARD AND PLANNING AND ZONING BOARD

MINUTES SEPTEMBER 29, 2016 7:00 PM

Town Hall Commission Chambers – 9293 Harding Ave., 2nd Floor Surfside, Florida 33154

DESIGN REVIEW BOARD

1. CALL TO ORDER

Vice Chair Judith Frankel called the meeting to order at 7:03 p.m. and introduced new DRB member Gregg Covin.

2. ROLL CALL

Recording Clerk Melissa Richards called the roll with the following members present: Vice Chair Judith Frankel, Board Member Brian Roller, Board Member Richard Iacobacci, Board Member Jorge Gutierrez, Board Member Peter Glynn, and Board Member Gregg Covin. Chair Lindsay Lecour was absent. Commissioner Daniel Gielchinsky attended as liaison.

3. APPROVAL OF MINUTES: AUGUST 25, 2016

Board Member Iacobacci made a motion to approve. The motion received a second from Board Member Gutierrez and all voted in favor. Liaison Gielchinsky gave an update on the Commission level.

4. DESIGN REVIEW BOARD APPLICATIONS:

A. Request of the Owner of Property located at 9532 Carlyle Avenue

The applicant is proposing the construction of a second story addition to the existing Single-family residence. This application was deferred from the August Design Review Board meeting due to concerns with the roof top deck. The applicant has decided to remove the roof

top deck.

Town Planner Sarah Sinatra presented the item. Member Roller spoke about consistent material being used.

Board Member Gutierrez made a motion to approve with the following condition:

1. The rear setback shall be no less than 20 feet measured from the closet point of the home to the rear of the property line.

The motion received a second from Board Member Glynn and all voted in favor with Chair Lecour absent.

B. Request of the Owner of Property located at 9000 Bay Drive.

The applicant is requesting a four-foot high picket style fence along the east portion of their property to enclose the portion of their lot that they utilize as their side yard. The fence will be concealed with existing landscaping.

Town Planner Sarah Sinatra presented the item.

Board Member Roller made a motion to approve. The motion received a second from Board Member Gutierrez and all voted in favor with Chair Lecour absent.

C. Request of the Owner of Property located at 9454 Harding Avenue.

The applicant is requesting an illuminated channel lettering sign for a new retail shop, Levinsky Roasting, Nuts & Dried Fruits. The proposed signage includes red and white lettering and a channel letter logo.

Town Planner Sarah Sinatra presented the item. There was discussion regarding re-patching vs. restoring a façade.

Board Member Roller made a motion to approve with the following conditions:

- 1. No electrical equipment shall be visible.
- 2. The existing electrical equipment shall be removed and concealed.
- 3. The façade shall be restored and repainted.

The motion received a second from Board Member Gutierrez and all voted in favor with Chair Lecour absent.

5. DISCUSSION ITEMS:

A. Architectural Significant Buildings on H120 Zoned Lots

Commissioner Gielchinsky presented the item. He gave an overview of the item and what was deliberated at the September 13, 2016 Commission Meeting and read comments from Members of the Commission. Attorney Graham Penn spoke about the ordinance and gave a detailed visual presentation. Mr. Halpern gave information on the item. Assistant Town Attorney Jane Graham gave information about opting out of the Miami-Dade County Historic Preservation Authority.

The Board discussed the item and expressed their views. Architect Kobi Karp answered questions from the Board and Town Manager Olmedillo gave some insight on the item.

After a lengthy discussion, Member Glynn summarized that the DRB should have complete rights and final say on what is architecturally significant and requests the applicant to bring back a copy of a study for the DRB review.

Vice Chair Frankel opened the public hearing.

- George Kousoulas a resident and architect spoke in favor of the ordinance and thought it was very good.

- Mayor Daniel Dietch speaking as a resident spoke about the ordinance and why he is in favor of the ordinance. The Mayor gave further details and answered questions from the Board.

No one else wishing to speak, Vice Chair Frankel closed the public hearing.

The Board is not in favor of moving forward at this time but would like to review this further and requests copies of the study. They also suggested some new language in the ordinance as per their discussion.

Board Member Roller left at approximately 8:40 p.m. Liaison Gielchinsky left at 9:15 p.m.

5. ADJOURNMENT.

There being no further business to come before the Design Review Board the meeting adjourned at 9.44 p.m.

Accepted this _____day of _____, 2016

Chair Lindsay Lecour

Attest:

Sandra Novoa, MMC Town Clerk

PLANNING AND ZONING BOARD

MINUTES SEPTEMBER 29, 2016 7:00 PM

1. CALL TO ORDER

Vice Chair Judith Frankel called the meeting to order at 9:45 p.m.

2. ROLL CALL

Recording Clerk Melissa Richards called the roll with the following members present: Vice Chair Judith Frankel, Board Member Richard Iacobacci and Board Member Peter Glynn. Board Member Brian Roller and Chair Lindsay Lecour were absent.

3. APPROVAL OF MINUTES: August 25, 2016

Board Member Glynn made a motion to approve. The motion received a second from Board Member Iacobacci and all voted in favor with Chair Lecour and Board Member Roller absent.

4. ORDINANCE: MONUMENT SIGN

AN ORDINANCE OF THE TOWN COMMISSION OF THE TOWN OF SURFSIDE, FLORIDA AMENDING CHAPTER 90 "ZONING"; SECTION 90-69. DEFINITIONS; AMENDING THE DEFINITION OF "AREA" OF A SIGN TO INCLUDE THE SUPPORTING STRUCTURE WITHIN THE MAXIMUM ALLOWABLE SIGN AREA; AMENDING THE DEFINITION OF "MONUMENT SIGN" TO ADD THAT THE BASE OF THE SIGN IS INDEPENDENT OF THE WALL, ENTRY FEATURE OR FENCE; PROVIDING FOR INCLUSION IN THE CODE; REPEALING ALL ORDINANCES OR PARTS OF ORDINANCES IN CONFLICT HEREWITH; AND PROVIDING FOR AN EFFECTIVE DATE.

Recording Clerk Melissa Richards read the title of the ordinance. Town Planner Sarah Sinatra presented the item.

Vice Chair Frankel opened the public hearing. No one wishing to speak Vice Chair Frankel closed the public hearing.

There was no discussion by the Board.

Board Member Glynn made a motion to recommend approval to the Commission. The motion received a second from Board Member Iacobacci and all voted in favor with Chair Lecour and Board Member Roller absent.

4. DISCUSSION ITEMS:

Town Planner Sinatra gave a brief update on the items below.

- **1.** Carport Canopy
- 2. Requiring Notice of Demolition of Houses
- **3.** Workforce housing update
- **4.** Construction hours update
- 5. Roof Pitch & Height
- 6. Future Agenda Items

6. ADJOURNMENT.

There being no further business to come before the Planning and Zoning Board the meeting adjourned at 9.57 p.m.

Accepted this _____day of _____, 2016

Chair Lindsay Lecour

Attest:

Sandra Novoa, MMC Town Clerk



MEMORANDUM

To:	Design Review Board
Thru:	Guillermo Olmedillo, Town Manager
From:	Sarah Sinatra Gould, AICP, Town Planner
CC:	Linda Miller, Town Attorney
Date:	October 27, 2016
Re:	9348 Abbott Avenue, Side Addition

The property is located at 9348 Abbott Avenue, within the H30B zoning district. The applicant is proposing to enclose an existing screened in patio. This is located on the side of the home, not visible to the street.



Staff has reviewed the current application for consideration by the Design Review Board. In this report Staff presents the following:

- Applicable Zoning Code regulations, along with the results of the review
- Applicable Design Guidelines standards, along with the results of the review
- Staff Recommendation

STANDARDS / RESULTS Town of Surfside Zoning Code, Applicable Requirements

Sec. 90-45. Setbacks

Setbacks	Required	Proposed
Primary Frontage	Minimum 20 feet	N/A
Interior side	Minimum 6.5 feet	5.1 feet
Rear	Minimum 20 feet	N/A

Sec. 90.49 Lot standards

Lot Standards H30B	Required	Proposed
Minimum Lot width	50 feet	50 feet
Minimum lot area	5,600 feet	5,630 square feet
Maximum lot coverage	40%	40%
Pervious area	35% (minimum)	No change

Sec. 90.50 Architecture and roof decks

	Required	Proposed
Unique Elevation	A unique elevation from the main buildings of the adjacent two (2) homes shall be created through the modulation of at least three (3) of the following architectural features: (a)Length, width and massing of the structure; (b)Number of stories; (c)Façade materials; (d)Porches and other similar articulation of the front façade; (e)Number and location of doors and windows; and (f)Roof style and pitch.	The façade is stucco.
Wall openings	10% for all elevations	The proposed south elevation includes two new windows.
Roof Material	 (a) Clay Tile; (b) White concrete tile; (c) Solid color cement tile which color is impregnated with the same color intensity throughout, provided said color if granted approval by the Design Review Board; (d)Architecturally embellished metal if granted approval by the Design Review Board; or 	Flat roof is proposed.

(e)Other Florida Building Code approved roof material(s) if	
granted approval by the Design	
Review Board.	

Town of Surfside Adopted Residential Design Guidelines Building Massing

Required	Proposed
Building forms should be varied enough to avoid monotony and to avoid pyramidal massing and should be compatible with surrounding houses.	Consistent

Decorative Features

Required	Proposed
Decorative features should be stylistically	Consistent.
consistent throughout the entire building.	Consistent.
	·

Overall Architectural Style

Required	Proposed
The overall style of each house should be consistent on all sides of the building, as well as among all portions of the roof.	Consistent.

Wall Materials and Finishes

Required	Proposed
The same material should be used on all building elevations unless multiple materials are a legitimate expression of the particular style.	The building will be stucco.

Roof Materials, Types, and Slopes

Required	Proposed
Roof types and slopes should be generally	Consistent
the same over all parts of a single building.	
Restricted materials for roofs are pre- determined in the Town's Building Code, which restricts roofing materials to: 1. Clay tile; 2. White concrete tile; 3. Solid color cement tile which color is impregnated with the same color intensity throughout, provided said color is first approved by the planning and zoning board; and 4. Metal.	Flat roof is proposed.

Windows and Trims

Window styles should always be consistent among all elevations of a building.	Consistent.
Frame materials should never vary on a single building.	No variation.
Window, door and eave trim should be consistent on all elevations of the house	Consistent.

RECOMMENDATION


Staff recommends approval.



MEMORANDUM

То:	Design Review Board
Thru:	Guillermo Olmedillo, Town Manager
From:	Sarah Sinatra Gould, AICP, Town Planner
CC:	Linda Miller, Town Attorney
Date:	October 27, 2016
Re:	9257 Dickens Avenue, New Residence

The property is located at 9257 Dickens Avenue, within the H30B zoning district. The applicant is proposing the construction of a new two story single-family residence.



Staff has reviewed the current application for consideration by the Design Review Board. In this report Staff presents the following:

- Applicable Zoning Code regulations, along with the results of the review
- Applicable Design Guidelines standards, along with the results of the review
- Staff Recommendation

STANDARDS / RESULTS Town of Surfside Zoning Code, Applicable Requirements

Sec. 90.43 Maximum building heights

Height	Required Maximum	Proposed
H30B	30 feet	29 feet

Sec. 90-45. Setbacks

Setbacks	Required	Proposed
Primary Frontage	Minimum 20 feet	25 feet, 9 inches
Interior side	Minimum 5 feet	5 feet
Rear	Minimum 20 feet	26 feet, 9 inches

Sec. 90-45. Setbacks

H30B UPPER STORY FLOOR AREA IS LESS THAN 80% OF FIRST STORY FLOOR AREA	Required	Proposed 76%		
Maximum Lot Coverage	40%	39%		
FIRST STORY	FIRST STORY			
Primary Frontage	Minimum 20 feet	25 feet, 9 inches		
Interior side	Minimum 5 feet	5 feet		
Rear	Minimum 20 feet	26 feet, 9 inches		
UPPER STORY				
Primary frontage	Minimum 20 feet/Average 30 feet	29 feet, 2 inches		
Interior side	Minimum 5 Feet/ Average 10 feet	Average of 10 feet		
Rear	Minimum 20 feet/ Average n/a	26 feet, 9 inches		

Sec. 90.49 Lot standards

Lot Standards H30B	Required	Proposed
Minimum Lot width	50 feet	50 feet
Minimum lot area	5,600 feet	5,625 square feet
Maximum lot coverage	40%	39%
Pervious area	35% (minimum)	35%

Sec. 90.50 Architecture and roof decks

	Required	Proposed
	A unique elevation from the main	The façade is stucco,
	buildings of the adjacent two (2)	glass and stone cladding
Unique Elevation	homes shall be created through	and is a two story
Unique Elevation	the modulation of at least three (3)	structure, which is
	of the following architectural	different that the
	features:	neighboring facades.

	 (a)Length, width and massing of the structure; (b)Number of stories; (c)Façade materials; (d)Porches and other similar articulation of the front façade; (e)Number and location of doors and windows; and (f)Roof style and pitch. 	
Wall openings	10% for all elevations	North elevation: 19.3% South elevation: 11.2% East elevation: 23.5% West elevation: 41.7%
Roof Material	 (a) Clay Tile; (b) White concrete tile; (c) Solid color cement tile which color is impregnated with the same color intensity throughout, provided said color if granted approval by the Design Review Board; (d)Architecturally embellished metal if granted approval by the Design Review Board; or (e)Other Florida Building Code approved roof material(s) if granted approval by the Design Review Board. 	Flat roof is proposed.

Paving Yards	Required	Proposed
Front setback permeability	50% minimum	50%
Front yard landscaped	30% minimum	50%
Rear yard landscaped	20% minimum	40%
Number of Curb Cuts	One	One
Curb Cut side set back	5 feet minimum	5 feet
Curb cut width	18 feet width maximum	10 feet
Driveway Materials	Limited to the following 1. Pavers 2. Color and texture treated concrete, including stamped concrete 3. Painted concrete shall not be permitted. 4. Asphalt shall not be permitted.	Pavers

Required	Minimum Space Requirements	Proposed
----------	----------------------------	----------

Single-family	2 spaces	2 spaces
---------------	----------	----------

Sec. 90-89.4(6). Street Tree Requirements

Required	Required	Proposed
Street trees shall be required at one shade tree/palm tree per 20 linear feet of street frontage thereof along all public or private street right-of-ways in all zoning districts.	2 trees	2 trees

Sec. 90-95. Single-family H30A and H30B district landscape requirements.

Required	Required	Proposed
A minimum of five trees of two different species and 25 shrubs shall be planted per lot.	5 trees, 25 shrubs	3 trees, 6 palms (equivalent to 2 trees), 25 seagrapes and 135 clusia hedges

Town of Surfside Adopted Residential Design Guidelines Building Massing

Required	Proposed
Building forms should be varied enough to avoid monotony and to avoid pyramidal massing and should be compatible with surrounding houses.	Consistent

Main Entries

Required	Proposed
Prominent and oriented to the street	Main entry is prominent.
Rendered in appropriate scale for the block as well as the individual building	The majority of the structures are one story in nature and a two story structure, while allowed, is of a different scale than the neighboring properties.
Entry feature should not extend above the	The entry feature does not extend above
eave line of the structure	the eave line.
Should not be obstructed from view by fences,	Main entry is not obstructed from view.
landscaping or other visual barriers	

Decorative Features

Required	Proposed
Decorative features should be stylistically consistent throughout the entire building.	Consistent.

Overall Architectural Style

i i opeced	Required	Proposed
------------	----------	----------

	The overall style of each house should be consistent on all sides of the building, as well as among all portions of the roof.	Consistent.
F	Parking Driveways	

Required	Proposed
The width of paved driveways on private property as well as driveway cuts at the curb	10 feet
should be as narrow as possible	

Driveway Treatments

Required	Proposed
Town encourages the use of pavers	Pavers

Wall Materials and Finishes

Required	Proposed
The same material should be used on all	
building elevations unless multiple materials	The building will be stucco, glass and
are a legitimate expression of the particular	stone cladding.
style.	

Roof Materials, Types, and Slopes

Required	Proposed
Roof types and slopes should be generally	Consistent
the same over all parts of a single building.	
Restricted materials for roofs are pre- determined in the Town's Building Code, which restricts roofing materials to: 1. Clay tile; 2. White concrete tile; 3. Solid color cement tile which color is impregnated with the same color intensity throughout, provided said color is first approved by the planning and zoning board; and 4. Metal.	Flat roof is proposed.

Windows and Trims

Required	Proposed
Window styles should always be consistent among all elevations of a building.	Consistent.
Frame materials should never vary on a single building.	No variation.
Window, door and eave trim should be consistent on all elevations of the house	Consistent.

RECOMMENDATION

Staff recommends approval.



MEMORANDUM

To:	Design Review Board
Thru:	Guillermo Olmedillo, Town Manager
From:	Sarah Sinatra Gould, AICP, Town Planner
CC:	Linda Miller, Town Attorney
Date:	October 27, 2016
Re:	9528 Bay Drive – Garage Addition

The property is located at 9528 Bay Drive, within the H30A zoning district. The applicant is proposing the construction of an additional garage and a gate in the front of their single-family residence. The applicant's plans also show a trellis in the front and rear and a new driveway.



Staff has reviewed the current application for consideration by the Design Review Board. In this report Staff presents the following:

- Applicable Zoning Code regulations, along with the results of the review
- Applicable Design Guidelines standards, along with the results of the review
- Staff Recommendation

STANDARDS / RESULTS Town of Surfside Zoning Code, Applicable Requirements

Sec. 90-45. Setbacks

Setbacks	Required	Proposed
Primary Frontage	Minimum 20 feet	56.9 feet
Interior side	Minimum 7.5 feet	7.5 feet
Rear	Minimum 20 feet	20 feet

Sec. 90.49 Lot standards

Lot Standards H30A	Required	Proposed
Minimum Lot width	50 feet	75 feet
Minimum lot area	8,000 square feet	13,650 square feet
Maximum lot coverage	40%	33%
Pervious area	35% (minimum)	66%

Sec. 90.50 Architecture and roof decks

	Required	Proposed
Unique Elevation	A unique elevation from the main buildings of the adjacent two (2) homes shall be created through the modulation of at least three (3) of the following architectural features: (a)Length, width and massing of the structure; (b)Number of stories; (c)Façade materials; (d)Porches and other similar articulation of the front façade; (e)Number and location of doors and windows; and (f)Roof style and pitch.	The façade is stucco. Two garage doors are proposed. The applicant is also providing a new porch and trellis.
Wall openings	10% for all elevations	10.6%
Roof Material	 (a) Clay Tile; (b) White concrete tile; (c) Solid color cement tile which color is impregnated with the same color intensity throughout, provided said color if granted approval by the Design Review Board; (d)Architecturally embellished metal if granted approval by the Design Review Board; or (e)Other Florida Building Code approved roof material(s) if granted approval by the Design Review Board. 	Tile roof to match existing.

90-56.4 Front yard and corner yard fences and ornamental walls

Required	Proposed
4 ft + ½ ft per 10 feet of lot width exceeding 50 feet, maximum 5 ft. Maximum opacity of 50%	5 foot high, 50% opacity maximum

<u>Town of Surfside Adopted Residential Design Guidelines</u> Building Massing

osed
stent. The home is one story in t. The addition is a 306 square foot on which is consistent with the design house and surrounding properties.

Main Entries

Required	Proposed	
Prominent and oriented to the street	Main entry is prominent.	
Rendered in appropriate scale for the block as well as the individual building	The majority of the structures are one story in nature.	
Entry feature should not extend above the eave line of the structure	The entry feature does not extend above the eave line.	
Should not be obstructed from view by fences, landscaping or other visual barriers	Main entry is not obstructed from view.	

Decorative Features

Required	Proposed
Decorative features should be stylistically consistent throughout the entire building.	Consistent.
Overall Architectural Stude	

Overall Architectural Style

Required	Proposed	
The overall style of each house should be consistent on all sides of the building, as well as among all portions of the roof.	Consistent.	

Wall Materials and Finishes

Required	Proposed
The same material should be used on all building elevations unless multiple materials are a legitimate expression of the particular style.	The building will be stucco.

Roof Materials, Types, and Slopes

Required	Proposed	
Roof types and slopes should be generally the same over all parts of a single building.	Consistent	
Restricted materials for roofs are pre- determined in the Town's Building Code, which restricts roofing materials to:	Tile is proposed.	

 Clay tile; White concrete tile; Solid color cement tile which color is impregnated with the same color intensity 		
throughout, provided said color is first approved by the planning and zoning board; and 4. Metal.		

Windows and Trims

Required	Proposed
Window styles should always be consistent among all elevations of a building.	Consistent.
Frame materials should never vary on a single building.	No variation.
Window, door and eave trim should be consistent on all elevations of the house	Consistent.

RECOMMENDATION

Staff recommends approval.



MEMORANDUM

To:	Design Review Board
From:	Commissioner Daniel Gielchinsky
CC:	Guillermo Olmedillo, Town Manager
	Linda Miller, Town Attorney
	Sarah Sinatra Gould, AICP, Town Planner
Date:	October 27, 2016
Re:	Architecturally Significant Buildings on H120 Zoned Lots

Discussion: At the September 13, 2016 Town Commission meeting, Agenda Item 4B2 proposed a first reading ordinance to create a classification of "architecturally significant" buildings for older structures in H-120 zoned lots which may have architectural value. (See Attachment "A" Item 4B2 Commission Communication dated September 13, 2016 and Ordinance). At the September 13, 2016 meeting, the Town Commission discussed the item and voted to recommend that the Board review, discuss and make further recommendations as needed. Attached is an email dated September 22, 2016 from Graham Penn, Esq. which includes suggestions to amend the proposed first reading ordinance based on discussion from the Commission's first hearing. (See Attachment "B" Email dated September 22, 2016). On September 29, 2016 the Design Review Board requested the item be brought back for discussion for the October 27, 2016 meeting and to include graphics of the massing design. Attached is an email dated from October 19, 2016 from Graham Penn, Esq. which provides massing drawings. (See Attachment "C").

ATTACHMENT "A"



Town of Surfside Commission Communication

Agenda #:

Agenda Date:	September 13, 2016
Subject:	Architecturally Significant Buildings on H120 Zoned Lots
From:	Commissioner Daniel Gielchinsky

Background: A building owner / potential developer has approached the Commission with its ideas about how to balance the need for renovations and expansions to older buildings in the H-120 zone (east side of Collins Avenue). The owner's goals appear to be to preserve the buildings in order to retain the Town's character while allowing expansion to occur in a manner that would not require the building to comply with existing building codes that would have the building adopt a "wedding cake" style as additional floors are added to the existing structure. I have expressed my concern that older structures are at significant risk from sea level rise and storm surge because they were developed with ground floor elevations that are often significantly below the current requirements.

Some of the older structures in the H-120 zone have architectural value but may not meet the requirements to be qualified as "historic" under the Miami-Dade County Code. Accordingly, this proposed ordinance would create a classification of an "architecturally significant" building in the H-120 zone. The three architectural styles that are present in the Town are Mediterranean Revival, Streamline Modern, and Miami Modern. In order to qualify as architecturally significant under the terms of the proposed ordinance, a building would need to have been constructed prior to 1970 and incorporate at least three of the typical characteristics of its architectural style.

The proposed architectural significance program is not intended to supplant the County's existing historic preservation program, but to exist as an alternative for buildings that have value as being emblematic of the Town's architectural development. This concept is similar to that employed by the City of Miami Beach

1

to encourage the preservation of older properties outside of the City's historic districts.

Determination of Architectural Significance. The process would be initiated by the owner of an H-120 zoned lot who seeks to renovate and/or expand an existing building. The property owner would prepare an analysis of the architectural value of the building prepared by a license architect to be filed as part of an application seeking designation, at the property owner's sole cost and expense. The analysis, as well as any other information deemed necessary, would be reviewed by Town staff as well as a third party consultant retained by the Town at the property owner's sole expense. Because the designation process will be undertaken voluntarily by a property owner, the Town would not be responsible for any of the costs associated with the program.

If the Design Review Board determines that a building meets the requirements for designation, the property owner will be able to process a site plan approval application using the existing building's setbacks for any expansions or extensions. Renovations and new additions would not be subject to the standard H-120 setback requirements, i.e. the "wedding cake" effect of adding floors to an existing building. The expanded portion of the structure would be required to stay within the existing building envelope, and could not be constructed past the existing setbacks.

Proposed Standards for Architectural Significance. The attached ordinance will require a property owner to demonstrate that the building meets four criteria:

- 1. The building must be deemed to be a representative example of its architectural style. In order to qualify as a representative example, a building must incorporate at least three of the typical characteristics of its architectural style to be deemed to be architecturally significant.
- 2. The building must have not been altered in a manner in that substantially impacts the original building design or obscures significant architectural elements that are emblematic of its architectural style in a manner that cannot be reversed without unreasonable expense.
- 3. Significant exterior architectural characteristics, features, or details of the building remain intact.
- 4. The building embodies the scale, character and massing of the built context of its immediate area.

Application of Architectural Significance. Following the determination by the Design Review Board approving a property owner's request for a determination of architectural significance, any expansions to the existing building would be eligible

to rely on the existing building's setbacks rather than the setbacks that would other apply in the H-120 district.

While the ordinance would provide setback relief for construction in the H-120 zone, the ordinance would also place significant limits on new development. First, any redevelopment would need to remain consistent and compatible with the existing building, maintaining the architectural significance of the building. The attached ordinance would add three additional criteria to be applied by the Town in any application for a revision to, expansion of, or addition to, an architecturally significant building:

- 1. The proposed alteration or addition does not require demolition or alteration in a manner that would render the building no longer architecturally significant.
- 2. The proposed alteration or addition is designed in a manner that is compatible with the existing building.
- 3. The proposed alteration or addition is compatible with the as-built scale and character of the surrounding neighborhood.

Assuming the proposed expansion meets these additional criteria, would also require both the existing building and the new development to comply with the Town's minimum finished floor elevation requirements for all portions of the building.

The building owner believes that the attached proposed ordinance therefore: (1) incentivizes the preservation of existing buildings that have architectural significance by allowing reasonable and compatible expansions to existing buildings in the H-120 zone; and (2) helps encourage investment that protects existing buildings against the impact of sea level rise and storm surge.

ORDINANCE NO. 16-

AN ORDINANCE OF THE TOWN COMMISSION OF THE TOWN OF SURFSIDE, FLORIDA AMENDING CHAPTER 90 "ZONING", AND SPECIFICALLY AMENDING SECTION 90-2 "DEFINITIONS" AND 90-33 "ALTERATION OR ENLARGEMENT OF NONCONFORMING STRUCTURES" TO PERMIT ALTERNATIVES FOR THE REDEVELOPMENT OF EXISTING ARCHITECTURALLY SIGNIFICANT **BUILDINGS IN THE H120 ZONING DISTRICT: PROVIDING FOR INCLUSION IN THE CODE; REPEALING ALL ORDINANCES OR PARTS OF** ORDINANCES IN CONFLICT HEREWITH; AND **PROVIDING FOR AN EFFECTIVE DATE.**

WHEREAS, the Town of Surfside ("Town") proposes to amend its Code of Ordinances to address expansions to existing nonconforming architecturally significant structures in the H120 zoning district; and

WHEREAS, the current regulations discourage the renovation and expansion of existing buildings on H120 lots, which may lead to the deterioration of structures; and

WHEREAS, the Town desires to incentivize the preservation, renovation and enhancement of architecturally significant buildings on H120 zoned lots by amending the provisions governing nonconforming structures; and

WHEREAS, the Town proposes to provide an alternative development option for owners of buildings deemed architecturally significant; and

WHEREAS, the Town Commission held its first public hearing on September 13, 2016 having complied with the notice requirements required by Florida Statutes; and

WHEREAS, the Planning and Zoning Board, as the local planning agency for the Town, held its hearing on the proposed amendment on September 29, 2016 with due public notice and input; and

WHEREAS, the Town Commission conducted a second duly noticed public hearing on these regulations as required by law on October 13, 2016; and

WHEREAS, the Town Commission hereby finds and declares that adoption of this Ordinance is in the best interest of the Town.

NOW, THEREFORE, BE IT ORDAINED BY THE TOWN COMMISSION OF THE TOWN OF SURFSIDE, FLORIDA AS FOLLOWS: <u>Section 1.</u> Recitals. The foregoing "WHEREAS" clauses are ratified and confirmed as being true and correct and are made a specific part of this Ordinance.

Section 2. Code Amendment. The code of the Town of Surfside, Florida is hereby amended as follows:

Sec. 90-2. - Definitions.

* *

Architecturally Significant Building: A building constructed prior to 1970 that has been determined by the Town, at the request of a property owner, to possess characteristics of a specific architectural style constructed in the Town pursuant to Section 90-33(3) of the Town Code. The exterior of the structure must be recognizable as an example of its style and/or period, and its architectural design integrity must not have been modified in a manner that cannot be reversed without unreasonable expense. The three recognized significant architectural styles in the Town are Mediterranean Revival, Streamline Modern, and Miami Modern.

* *

Section 3. Code Amendment. The code of the Town of Surfside, Florida is hereby amended as follows:

Sec. 90-33. - Alterations or enlargement of nonconforming structures.

*

Except as provided in this section a nonconforming structure shall not be enlarged in any manner or undergo any structural alteration unless to make it a conforming structure. Such alteration or enlargement may be permitted provide that:

- (1) Enlargement or alteration itself conforms to the requirement of these regulations;
- (2) Building non-conformity only as to height area or floor area requirements may be altered or extended; enlarged so long as it does not increase the degree of non-conformity for the applicable district.
- (3) Alterations or additions to architecturally significant buildings on H120 zoned lots that are nonconforming as to setbacks may follow existing building lines as long as the alteration or addition maintains the architectural integrity of the existing building. The lesser of the current code-required setback or the existing building line shall be deemed to be the required setback line. Any redevelopment project undertaken under this subsection must comply with the Town's minimum finished floor elevation requirements for all portions of the building.

(a) <u>Determinations of Architectural Significance</u>. Determinations of architectural significance will be made as follows:

(1) All requests for a determination of architectural significance must be made by a property owner in writing on the forms promulgated by the Town. As part of the determination application, a property owner will submit an analysis of the architectural qualities of the existing structure prepared by a licensed architect, at the property owner's expense, demonstrating why the building is consistent with the Code's definition of an architecturally significant building. This analysis shall be accompanied with other materials deemed necessary by the Town Manager or designee to accommodate the review, including, but not limited to, all available data and documentation regarding the building, site, or features.

(2) The Town Manager or designee will review the analysis prepared by the property owner and issue a recommendation as to whether the building meets the Town's standards of architectural significance. The property owner shall be responsible for the Town's costs associated with this review, including the fees charged by any necessary consultants.

(3) Determinations of architectural significance will be made by the Design Review Board, after public hearing, based on the following requirements.

> (a) The building must be deemed to be a representative example of its architectural style. In order to qualify as a representative example, a building must incorporate at least three of the typical characteristics of its architectural style to be deemed to be architecturally significant. Elements of the relevant styles are as follows:

- i. Miami Modern.
 - (A) Use of readily available materials such as concrete block, exposed concrete, aluminum, stucco, stone and aggregate materials.
 - (B) Use of asymmetry, acute angles, boomerang shapes, cutouts, pylons, arches, geometric shapes, repetitive motifs or hyperparaboloids.

- (C) Use of plate-glass, ribbon, clerestory and canted windows.
- (D) The mixture of two or more textured surfaces.
- (E) Use of brise-soleils and architectural screen block.
- (F) Overhanging roof plates and projecting floor slabs.
- (G) Exemplifies a regional style of architecture constructed in the post-war period.

ii. Streamline Modern.

- (A) Building forms that evoke automobiles, trains, ocean liners, and airplanes.
- (B) Massing that reflects abstract, simplified forms with rounded corners devoid of much applied decoration.
- (C) Horizontal compositions, bands of windows, racing stripes, and flat roofs.
- (D) Use of vitrolite, glass block, chrome, stainless steel, and terrazzo.
- (E) "Eyebrow" ledges over the windows, front porches,
- (F) Use of nautical motifs like porthole windows, and bas-relief panels depicting tropical scenes.
- iii. Mediterranean Revival.
 - (A) Use of bell towers, awnings, porches, balconies, carved stonework.
 - (B) Style reflects the architectural influences of the Mediterranean coast: Italian, Byzantine, French, and Moorish themes from southern Spain.

- (C) Application of Spanish baroque decoration to openings, balconies, and cornices.
- (D) Use of arches, parapets, twisted columns, pediments, and other classical details.
- (E) Use of stucco walls, red tile roofs, wrought iron grilles and railings, wood brackets and balconies.
- (F) Use of casement windows.

(b) The building must have not been altered in a manner in that substantially impacts the original building design or obscures the significant architectural elements in a manner that cannot be reversed without unreasonable expense.

(c) <u>Significant exterior architectural characteristics</u>, features, or <u>details of the building remain intact</u>.

(d) The building embodies the scale, character and massing of the built context of its immediate area.

(b) Alterations to Architecturally Significant Buildings. Any alteration proposed for a building on H120 zoned lots determined by the Design Review Board to be architecturally significant will be reviewed by the Town Manager or his designee and the Design Review Board to determine whether:

- i. The proposed alteration or addition does not require demolition or alteration in a manner that would render the building no longer architecturally significant;
- ii. <u>The proposed alteration or addition is designed in a manner that is</u> compatible with the existing building; and
- iii. The proposed alteration or addition is compatible with the as-built scale and character of the surrounding neighborhood.

(c) Site Plan review for Architecturally Significant Buildings. Any addition requiring a site plan that is proposed for a building determined by the Design Review Board to

be architecturally significant will be reviewed by the Town Manager or designee, the Design Review Board, the Planning and Zoning Board, and the Town Commission to determine whether:

- i. The proposed alteration or addition does not require demolition or alteration in a manner that would render the building no longer architecturally significant;
- ii. The proposed alteration or addition is designed in a manner that is compatible with the existing building; and
- <u>iii.</u> The proposed alteration or addition is compatible with the as-built scale and character of the surrounding neighborhood.

<u>Section 4.</u> <u>Severability</u>. If any section, sentence, clause or phrase of this ordinance is held to be invalid or unconstitutional by any court of competent jurisdiction, then said holding shall in no way affect the validity of the remaining portions of this ordinance.

<u>Section 5.</u> <u>Inclusion in the Code</u>. It is the intention of the Town Commission, and it is hereby ordained that the provisions of this Ordinance shall become and made a part of the Town of Surfside Code of Ordinances, that the sections of this Ordinance may be renumbered or re-lettered to accomplish such intentions; and the word "Ordinance" may be changed to "Section" or other appropriate word.

<u>Section 6.</u> <u>Conflicts</u>. Any and all Ordinances and Resolutions or parts of Ordinances or Resolutions in conflict herewith are hereby repealed.

Section 7. Effective Date. This ordinance shall become effective upon adoption.

PASSED AND ADOPTED on first reading this ____ day of ______, 2016.

PASSED AND ADOPTED on second reading this ____ day of ______, 2016.

On Final Reading Moved by: _____

On Final Reading Second by:

FINAL VOTE ON ADOPTION:

Commissioner Daniel Gielchinsky	
Commissioner Michael Karukin	
Commissioner Tina Paul	
Vice Mayor Barry Cohen	
Mayor Daniel Dietch	

Daniel Dietch, Mayor

ATTEST:

Sandra Novoa, MMC, Town Clerk

APPROVED AS TO FORM AND LEGALITY FOR THE USE AND BENEFIT OF THE TOWN OF SURFSIDE ONLY:

los Linda Miller, Town Attorney

unda M

From: Sent: To: Subject: Graham Penn <GPenn@brzoninglaw.com> Thursday, September 22, 2016 1:58 PM Daniel Gielchinsky; Linda Miller; Guillermo Olmedillo; Sarah Sinatra Potential Amended Language for the Arch Sign Ordinance

Folks,

Based on the comments made during the Commission hearing, we think the following revised language might improve the ordinance:

1. There was discussion that the ordinance should take into account the existing size of buildings, especially on smaller lots, to avoid the creation of buildings that are out of scale with their surroundings. Accordingly, we would like the P&Z to consider recommending this language be added:

Redevelopment projects seeking to utilize the setback exception of this subsection shall be limited as follows:

Lots 100' or greater in width may increase the number of stories on the site by a ratio of 4 total floors for every existing floor, up to a maximum of 120'.

Lots less than 100' in width may increase the number of stories on the site by a ratio of 3 total floors for every existing floor, up to a maximum of 120'.

2. There was additional discussion suggesting that the "sustainability" requirements of the ordinance be increased. We therefore suggest the following bolded language be incorporated into the text:

Any redevelopment project undertaken under this subsection must comply with the Town's minimum finished floor elevation requirements for all portions of the building and further must be designed and developed in accordance with Leadership in Energy & Environmental Design (LEED) building design and construction standards.

We look forward to discussing the ordinance with the P&Z and DRB members next week. Thanks again.

Graham



From:	Graham Penn <gpenn@brzoninglaw.com></gpenn@brzoninglaw.com>
Sent:	Wednesday, October 19, 2016 11:27 AM
To:	Linda Miller; Sarah Sinatra; Guillermo Olmedillo
Subject:	Arch. Significant Building Ordinance


Linda,


As requested by the P&Z Board at its September 29th meeting, I delivered to the Town sets of massing drawings. These drawings compare redevelopment plans for a couple of sites that compare the current code to the proposed ordinance.


Graham




The information contained in this electronic message is privileged and confidential and is intended only for the use of the individual named above and others who have been specifically authorized to receive it. If the recipient is not the intended recipient, you are hereby notified that any dissemination, distribution or duplication of the communication is strictly prohibited. If you have received this communication in error, or if any problems occur with transmission, please immediately notify us by telephone (305) 374-5300.











Town of Surfside Design Review Board and Planning & Zoning Board Communication

Agenda Date: October 27, 2016

Subject: 8955 Collins Avenue and 8926 Collins Avenue and 8943 Harding Avenue

From: Guillermo Olmedillo, Town Manager Sarah Sinatra Gould, AICP, Town Planner

Table of Contents:

- 1. Application and Letter of Intent
- 2. Development Impact Committee
- 3. Resolution
- 4. Site Plan Package

REQUEST:

Carter McDowell, Esq. of Bilzin, Sumberg, for the owner, Asrr Suzer, 8955 LLC is proposing a site plan to develop a 12 story tower located at 8955 Collins Avenue. The proposed tower will include 16 units comprised 3, 4, 5 and 6 bedroom condominiums. The project includes residential on the east side of Collins Avenue and a parking structure with a tennis court on the west side of Collins Avenue.

The initial site plan application was submitted on May 31, 2016. Staff confirmed that the package was complete and scheduled a Development Review Group (DRG) meeting for June 20, 2016. The members of DRG include Planning, Engineering, Landscape Architecture, Survey, Traffic Engineering, Police, Town Administration and Building. 65 comments were provided to the applicant at this meeting. The applicant then revised the site plan and resubmitted a package on July 11, 2016 and a second DRG meeting was held on July 25, 2016.

The Development Impact Committee (DIC) consisting of the Town Manager, Town Attorney's Office, Town Planner, Building Official, Police Captain, Landscape Reviewer, Public Works Director, TEDACS Director and Parks and Recreation Director met in an open, advertised, televised session on September 1, 2016 to discuss this application. The applicant proffered \$160,000 to the Town to offset impacts from the project, which equates to \$10,000 per unit. The fee is based on their analysis of other Miami-Dade jurisdictions impact fees, which would have resulted in less funding.

The total gross acreage of the site is 1.35 acres, which would permit 130 units. The code requires a 15% reduction in density for aggregated properties, meaning, if a property is split

between more than one site and the owner wants the benefit of amalgamating that property, the property will be subject to a 15% overall density reduction. This results in the permitted density of 110 units, due to the properties on the west being aggregated. The applicant is demolishing 58 existing units and replace these units with 16 condominium units. The prior site's 58 units were mostly 1 and 2 bedroom units and the proposed condominium includes 57 bedrooms. This is a decrease of 42 units from the existing conditions. The number of bedrooms from the existing conditions to the proposed plan is slightly less.

STAFF RECOMMENDATION

Recommendation: Staff recommends that the Planning and Zoning Board recommend approval of the site plan application based on the acceptance of the Development Conditions.

Budget Impact: The applicant is proposing a \$160,000 voluntary proffer to mitigate off-site impacts resulting from the project.

Growth Impact: The property has a maximum density permitted of 110 units. The project includes 16 new condominium units, replacing 58 units. The existing site has 58 units made up of primarily one and two bedroom units and the proposed has 57 bedrooms. The project includes 42 less units than the existing conditions to offset the impacts of growth and number of bedrooms in the proposed site plan is slightly less than the existing.

Staff Impact: The applicant has funded the review through the cost recovery process and the building permit review will be funded through the building permit fees.

Sarah Sinatra Gould, AICP, Town Planner

Guillermo Olmedillo, Town Manager

SITE PLAN INFORMATION:

Address	8955 Collins Avenue		
General Location	East and west side of Collins Avenue, south of 90 th Street		
Property Size	East Parcel: .80 gross acres		
	West Parcel: .55 gross acres		
Zoning District	East Parcel: H120		
	West Parcel: H40		
Adjacent Zoning Districts	East Parcel: H120 to the north and south, H40 to the west		
	West Parcel: H40 & H30 to the north, H40 & H30 to the south, H30C and H30B to the west, and H120 to the east		
Future Land Use	East Parcel: High Density Residential/Tourist		
	West Parcels: Moderate High Density Residential		
Density Permitted	East Parcel: 109 units per acre		
	West Parcel: 79 units per acre		
	Total: 130 X 15% reduction = 110 units permitted		
Number of units proposed	East Parcel: 16 dwelling units		
	West Parcel: 0 dwelling units		
	TOTAL: 16 units proposed		
Number of parking spaces	East Parcel: 0 spaces		
	West Parcel:53 spaces		
	TOTAL Provided: 49 spaces		
	TOTAL Required: 34 spaces		

ZONING CODE, APPLICABLE REQUIREMENTS

Sec. 90.42

Minimum Unit Sizes	Minimum Required	Proposed
One-bedroom	800 square feet	N/A – none provided

Two-bedroom	950 square feet	N/A – none provided
Three-bedroom	1150 square feet	3,153 square feet
Four- six bedrooms	N/A	7,100 square feet
Four- six bedrooms	N/A	7,100 square feet

Sec. 90.43

Maximum Building Heights	Maximum Required	Proposed
H120	120 feet maximum	120 feet
H40	40 feet maximum	35 feet
НЗОС	30 feet max	0 feet – No vertical structure is proposed on the H30C property, only a parking ramp.

Sec. 90.44

Modification of Height	Maximum	Permitted	Proposed	Must be of high architectural quality integral to the design of the building
H120	20ft	30% of roof area	20 feet	· ·
H40	12 ft.	10% of roof area	12 feet	The mechanical equipment, rooftop decks and parapet walls meet these criteria.
H30C	3 feet	10% of roof area	0 feet	

Sec. 90.45(b)

Minimum Required		Proposed	
Front (Collins Avenue)	40 ft	40 ft	
Rear (Beach)	30ft	141 ft	
Setback from platted bulkhead line	20 ft	21 ft	
Side	10 ft	10 ft	
Front (Collins Avenue)	20 ft	20 ft	
Side	10ft	10 ft	a mana mara ana ana ana ana ana ana ana ana ana
Rear	10 ft	10 ft	
Front (Harding Avenue)	20 ft	20 ft	
	Front (Collins Avenue) Rear (Beach) Setback from platted bulkhead line Side Front (Collins Avenue) Side Rear	Front (Collins Avenue)40 ftRear (Beach)30ftSetback from platted bulkhead line20 ftSide10 ftFront (Collins Avenue)20 ftSide10ftRear10 ft	Front (Collins Avenue)40 ft40 ftRear (Beach)30ft141 ftSetback from platted bulkhead line20 ft21 ftSide10 ft10 ftFront (Collins Avenue)20 ft20 ftSide10 ft10 ftSide10 ft10 ftSide10 ft10 ftSide10 ft10 ft

Side	10 ft	10 ft
Rear	N/A	

Sec. 90.47

Yards generally, allowable projections	Required	Proposed
H120 - Projections of balconies features into required yards	Maximum 8 feet for front, secondary and rear and 5 feet for interior side	6 foot 9 inch front encroachment and 3 foot 8 inch side encroachment
H30C & H40 – Projection of open, unenclosed building entrance porches, platforms, stairs or paved terraces,	Maximum 6 feet and the encroachments shall not provide less than a 24-inch setback to the property line.	No encroachments proposed.

Sec. 90.47.8

Cantilevered Canopy	Required	Proposed
	Must be completely supported (cantilevered) from the main structure	Supported (cantilevered) from main structure.
Cantilevered canopy	Minimum 65% transparent	Canopy is more than 65% transparent
will be permitted in the	Maximum frontage of 30 feet in width	30 feet proposed
required front yard, subject to the following	Maximum 20 foot extension into front setback	Extends 18 feet, 6 inches into setback
	Shall not extend into any side setback area	Does not extend into side setback area

Sec. 90.49

Required	Proposed
	East Parcel: 100 ft
50 feet	West Parcel fronting Collins: 150 ft
	West Parcel fronting Harding: 50 ft
	East Parcel: 27%
20%	West Parcel: 26%

Sec. 90-49.4. - Structured parking garages.

	Required	Proposed
	For every 50 feet of a building wall in any direction, there shall be a three- foot minimum change in wall plane.	North/South elevation= 50' with 15' change in wall plane West elevation= 38'-4" with 15' change in wall plane
	For every 100 feet of a building wall parallel to the public right of way, there shall be a minimum ten-foot wide and minimum three-foot deep separation of wall plane	Minimum ten-foot wide and minimum three-foot deep separation of wall plane.
Overall form	Façade treatments fronting a public right-of-way shall provide architectural treatments consistent with and compatible to those across the public right-of-way or abutting properties and consistent with immediate buildings.	Façade treatments fronting a public right-of-way will have architectural treatments consistent with and compatible to those across the public right-of-way or abutting properties and consistent with immediate buildings
	For the first ten feet of height along all blank walls, a minimum of 80 percent landscape coverage, such as a vine or hedges, shall be installed and maintained.	80 percent landscape coverage for first 10 feet
	For façades above the first ten feet, a minimum of 50 percent landscape coverage, such as vines or planters, shall be installed and maintained.	50 percent landscape above first 10 feet
	All vegetative coverage shall be maintained and watered appropriately to sustain health and coverage indefinitely without adverse impact to the structure.	All vegetative coverage will be maintained and be watered appropriately to sustain health and coverage indefinitely without adverse impact to the structure
	Service areas and mechanical equipment associated with a primary use are permitted.	Mechanical equipment room proposed in parking structure
Ground floor level façade	Façades shall not provide wall openings greater than eight feet in any direction, except for ingress and egress purposes. All wall openings, except for ingress and egress purposes, shall be separated by a minimum five-foot wide wall.	All openings are for ingress/egress use only

Sec. 90.50.1(2)

Architecture	Required	Proposed
All elevations for new structures and multi- story additions (additions greater than fifteen (15) feet in height)	Minimum of 10% wall openings including windows, doors or transitional spaces defined by porches, porticoes or colonnades.	East and west buildings both meet or exceed 10% wall openings
Roof materials are limited as follows:	 a. Clay Tile; or b. White concrete tile; or c. Solid color cement tile which color is impregnated with the same color intensity throughout, provided said color if granted approval by the Design Review Board; d. Architecturally embellished metal if granted approval by the Design Review Board; or e. Other Florida Building Code approved roof material(s) if granted approval by the Design Review Board. 	Roof deck of east building will be a private roof terrace for the penthouse and will consist of a pool. The west building will include a tennis court on the roof.

Sec. 90.50.2 (3)

Roof Deck Provisions	Required	Proposed
	a. Maximum 70% of the aggregate roof area;	50%
Roof Decks are limited to	b. Shall not exceed the maximum roof height required by any abutting property's zoning designation;	120 feet
	c. Minimum setback of 10 feet from the roofline on all sides	10 feet

Sec. 90.61.1

Paving in front and rear yards in H40 Districts	Required	Proposed
Front setbacks, amount that may be paved with any type of material that is not readily permeable by rainwater and groundwater.	Maximum 50% paved	24% paved
Front Yard Landscaping	Minimum 30%	Approximately 76%
Rear Yard Landscaping	Minimum 20%	24%

Sec. 90.67.2

	Required	Proposed
Underground utilities	All utilities including telephone, cable, and electrical systems shall be installed underground.	The lines will be installed underground and have developed their landscaping plans accordingly.

Sec. 90.77(c)

	Minimum Required	Proposed
Off-Street Parking	34 Spaces	East Parcel: 0 West Parcel: 49 TOTAL: 49

Sec. 90.83

Off-Street Loading	Minimum Required	Proposed
Multifamily, 20,000-100,000 sq ft	The gross leasable area is less than 100,000, therefore 1 loading space is required	1 space on site

Sec. 90.91			
Vegetative Provisions	Minimum Required	Proposed	
Xeriscape in pervious area	50%	87%	

Sec. 90.91.2

Buffers	
Landscape buffer adjacent to streets and abutting properties	Application meets or exceeds all requirements.

Sec. 90.93	
Open Space	
Landscaping along all buildings and structures, shrubs and trees required in open space	Application meets or exceeds all requirements.

APPLICATION AND LETTER OF INTENT



DRB Meeting	/ 20_
pplication / Plans Due	/ / 20

Application / Plans Due

TOWN OF SURFSIDE MULTI-FAMILY AND NON-RESIDENTIAL SITE-PLAN APPLICATION

A complete submittal includes all items on the "Multifamily and Non-Residential Site-Plan Application Submission Checklist" document as well as completing this application in full. The owner and agent must sign the application with the appropriate supplemental documentation attached. Please print legibly in ink or type on this application form.

PROJECT INFORMATIC	<u>N</u>
OWNER'S NAME	ASRR SUZER 8955 LLC
PHONE / FAX	917-902-6876
AGENT'S NAME	Husein Sonaka
ADDRESS	201 Madison Avenue, 27m PI, New YONK, NY 10016
PHONE / FAX	212-971-0111
PROPERTY ADDRESS	8955 Collins Avenue, surfside, FL 33154
ZONING CATEGORY	HIZO, HUD, and HSOC
DESCRIPTION OF PROPOSED WORK	Applicant is seeking site plan approval for a
FROFOSED WORK	residential condominium.

INTERNAL USE ONLY		
Date Submitted		Project Number
Report Completed	-	Date
Fee Paid	\$	

Γ

ZONING STANDARDS	Required	Provided	
Plot Size	Multiple za	oning designations included	
Setbacks (F/R/S)	in project	site - Please refer to plans	
Lot Coverage	for zonin	g data.	
Height		J	
Pervious Area			
		5/4/16	
SIGNATURE OF OWNER	DATE	SIGNATURE OF AGENT DATE	
W	Town of Sur	fside – Multi-Family and Non-Residential Site Plan Application	



TOWN OF SURFSIDE MULTI-FAMILY AND NON-RESIDENTIAL SITE-PLAN APPLICATION PLANNING AND ZONING BOARD Rules and Procedures (June 2002)

The Planning and Zoning Board shall generally meet the last Thursday of each month at 7:00 pm. at Town Hall.

Plans and completed applications (including all supporting documentation) must be submitted to the Building Department at least 21 days prior to the meeting, with the payment of applicable fees (example: \$200.00 for Plan Review for Zoning), at which time they will be considered. Incomplete plans and applications will not be processed.

The applicant or duly authorized agent (per ownership affidavit) must be present at the meeting. If there are no applications for consideration by the Planning and Zoning Board, the monthly meeting may be cancelled at the discretion of the Chairman of the Board.

Please advise the name of the Representative who will attend the hearing on behalf of this application:

ME OF REPRESENTATIVE

OWNER AFFIDAVIT FOR CORPORATION OR PARTNERSHIP

STATE OF COUNTY O


being duly sworn. depose and that sav 1 ន៣ the of ASRR Suzer 8955 LLC, a Delaware Limited liability Company, which is the 10 Owner of the property located at 8955 Collins Ave, more particularly described on Exhibit A and Bilzin Sumberg Beana Price & Axelrod LLP has been authorized by such entity to file this application with the Town of Surfside, Florida.; the application and all sketches, data and other supplementary matter attached to and made a part of the application are true and correct to the best of our knowledge and belief. We understand this application must be completed and accurate before a hearing can be advertised. I also hereby authorize the Town of Surfside to enter the subject property for the purpose of posting a NOTICE OF PUBLIC HEARING on the property as required by law and I take the responsibility of removing this notice after the date of hearing.

SIGNATURE 20 0. The foregoing instrument was acknowledged day of , who has produced as identification and/or is personally NOTARY SEAL OR STAMP NOTARY PUBLIC Patricia M. Lemanski NOKARY PUBLIC. STATE OF NEW YORK Begistration No. 01 LEA113145 1 4 In New York County Hadin Nor York Co My Commission Expires: PRINT NAME

Owner Affidavit: Survey

STATE OF COUNTY OF

I, Alex Sapir, being duly sworn, depose and say that I am an Officer of ASRR Suzer 8955 LLC, a Delaware Limited Liability Company, which is the Owner of the property located at 8955 Collins Avenue, 8926 Harding Avenue and 8943 Harding Avenue, in the Town of Surfside, Florida, 33154 (collectively, the "Property"), more particularly described in Exhibit "A", and that no changes to said Property have occurred since the completion of the attached survey, prepared by Fortin, Leavy, Skiles, Inc, dated 12/29/15 - 40000, that would affect the accuracy of or information contained in said survey. 5/26/16



Sworn to and subscribed before me this 25 day of May, 2016. The foregoing instrument was acknowledged before me by Alex Sapir, Officer of ASRR Suzer 8955 LLC, a Delaware Limited Liability Company, who has produced Drivers (iCunse as identification and/or is personally known to me and who did/did not take an oath.

NOTARY PUBLIC

NOTARY SEAL OR STAMP

JAMIE SHOSHANA NEMATZADEH

PRINT NAME

My Commission Expires: $\frac{1}{13}/13$



Carter N. McDowell 305-350-2355 Fax 305-351-2239 cmcdowell@bilzin.com

May 27, 2016

Sarah Sinatra Town Planner Town of Surfside 9293 Harding Avenue Surfside, FL 33154

Re: Letter of Intent for Site Plan Approval for Property Located at 8955 Collins Avenue, Surfside, Florida

Dear Ms. Sinatra:

This firm represents ASRR Suzer 8955 LLC, the applicant ("Applicant') and owner of the property located at approximately 8955 Collins Avenue in the Town Surfside (the "Property"). more particularly described in Exhibit "A" attached hereto. The Applicant respectfully requests site plan approval for a proposed residential condominium to be located on the Property (the "Project').

The Project consists of two corresponding structures to the east and west of Collins Avenue. The 12-story, 104,515 square-foot structure to the east will contain 16 residential units and associated amenities. This structure will replace an existing condominium with approximately 40 residential units, greatly reducing the density and traffic generation of the site. The Project's 63 parking spaces will be provided in the four-story, 48,162 square-foot west structure along with recreational uses and related facilities.

Thoughtfully designed by Citterio-Viel & Partners and Kobi Karp Architecture and Interior Design, the Project's massing is articulated with a series of terraces, creating beautiful outdoor spaces while allowing the building to step back from neighboring structures. The use of prestigious materials, natural stone, bronze-colored finishes, and glass respects the historical context of Surfside while offering contemporary structures that will enhance the aesthetic value of the surrounding Collins Avenue corridor.

The Applicant is not aware of any variances or additional zoning approvals necessary for this Project. Based on the foregoing, the Applicant respectfully requests site plan approval from the Town of Surfside. Please do not hesitate to contact me should you have any questions or need additional information.

For Carter N. McDowell

CNM:BSBPA





Carter N. McDowell Tel: 305-350-2355 Fax: 305-351-2239 cmcdowell@bilzin.com

October 7, 2016

Guillermo Olmedillo Town Manager Town of Surfside 9293 Harding Avenue Surfside, FL 33154

Re: <u>Voluntary Proffer for ASRR Suzer Project at 8955 Collins Avenue</u> <u>Project No.: 08-1763.26</u>

Dear Mr. Olmedillo:

This firm represents ASRR Suzer 8955 LLC, the applicant ("Applicant') and owner of the property located at 8955 and 8926 Collins Ave and 8943 Harding Avenue in the Town Surfside (the "Property"). As you are aware the Applicant has applied for site plan approval for the development of a residential condominium on the Property (the "Project").

The Project consists of two structures to the east and west of Collins Avenue. The primary 12-story condominium structure located on the eastern lots will contain 16 residential units and associated amenities. This structure will replace the former Winter Garden condominium, which contained approximately 44 residential units. The secondary three-story structure, located on the western lots, will provide the Project's 49 parking spaces along with recreational uses and related facilities.

As the Town has not adopted its own impact fees, in lieu of those impact fees for the Project, as part of its application for Site plan approval the Applicant hereby proffers to make a voluntary contribution of \$10,000 per condominium unit, totaling \$160,000, to the Town of Surfside prior to the issuance of the main building permit for the construction of the Project. The Applicant suggests that these funds be used for recreational improvements to the beach and along the shoreline or pedestrian improvements along the southern portion of Collins Avenue, but leaves the final determination as to the use of these funds for capital improvements to the discretion of the Town Commission. Please do not hesitate to contact me should you have any questions or need additional information.

arter N. McDowell

CNM cc: Sarah Sinatra Gould Linda Miller, Esg

MIAMI 5174335.2 82110/47752

DEVELOPMENT IMPACT COMMITTEE REPORT

DEVELOPMENT IMPACT COMMITTEE MEETING

The Development Impact Committee (DIC)* met on September 1, 2016 to discuss the application for the 8955 Collins Avenue ("the Project"). The DIC meeting was attended by the following:

Staff Attendees: Guillermo Olmedillo, Town Manager Joe Kroll, Public Works Director Linda Miller, Town Attorney Jane Graham, Assistant Town Attorney Nancy Stroud, Consulting Attorney Sarah Sinatra Gould, Town Planner Bill Tesauro, Landscape Reviewer Chief Allen, Police Ross Prieto, Building Official

Applicant Attendees:

Nathan Feldman, Owner's Representative Carter McDowell, Attorney, Bilzin Sumberg Carly Grimm, Attorney, Bilzin Sumberg Matt Picard, Architect, Kobi Karp Kemal Muskara, Architect, Kobi Karp Walter Lugo, Engineer, Ocean Engineering Laura Rogers, Landscape Architect, Enea Carolina Monterio, Landscape Architect, Enea

Citizen Attendees (who signed in): None

***NOTE:** The DIC meetings are televised on the Town's Channel 77 and are well on the Town's website and posted on Town Hall.

The following were discussed:

- 1. The applicant shall provide an easement for the use of the hardpack.
- 2. The valets must go around the block rather than attempting to cross Collins from the garage exit on the west side of the property directly to the east side of Collins.

The applicant proposed a \$160,000 contribution to the Town.

RESOLUTION

RESOLUTION NO. 16-Z-0

A RESOLUTION OF THE TOWN OF SURFSIDE, FLORIDA, PLANNING AND ZONING **BOARD**; RECOMMENDING **APPROVAL OF A SITE PLAN APPLICATION, PURSUANT TO** SECTION 90-41 ET SEQ. OF THE ZONING CODE TO PERMIT THE DEVELOPMENT OF PROPERTY LOCATED ON THE EAST AND WEST SIDES OF COLLINS AVENUE WITH THE ADDRESSES OF 8955 COLLINS AVENUE AND 8926 COLLINS **AVENUE** AND 8943 HARDING **AVENUE** FOR 16 CONDOMINIUM UNITS AND A PARKING STRUCTURE AND CONDITIONS RECREATIONAL AMENITIES WITH OF APPROVAL: PROVIDING FOR A SEVERABILITY CLAUSE AND PROVIDING FOR AN EFFECTIVE DATE.

I. <u>RECITALS.</u>

WHEREAS, ASRR SUZER 8955, LLC ("Applicant"), Owners of the properties located at 8955 Collins Avenue and 8926 Collins Avenue and 8943 Harding Avenue, Surfside, FL 33154, with a general location of the east and west sides of Collins Avenue south of 90th Street, Surfside, FL, (the "Property") submitted an application to the Town of Surfside, Florida (the "Application") on May 4, 2016, requesting site plan approval for a development of a 12 story tower housing 16 condominiums and associated amenities, and a 3 story parking structure with recreational uses and related facilities; and

WHEREAS, the project proposes to demolish approximately 58 existing dwelling units of an existing condominium known as Winter Gardens; and

WHEREAS, the project proposes to reduce the total number of existing dwelling units (58) by a net of 42 units for a total of 16 dwelling units, and slightly fewer total bedrooms; and

Plans are on file and may be examined in the Building Department entitled "8955 Collins," which plans may be modified at public hearing (hereinafter referred to as the "Plans") prepared by Kobi Karp Architecture and Interior Design and consisting of 94 Plan sheets.

Legal Description:	See attached Exhibit "A" "Legal Description"
ADDRESS:	8955 Collins Avenue and 8926 Collins Avenue and 8943 Harding Avenue, Surfside, FL 33154

WHEREAS, on September 1, 2016, the Town's Development Impact Committee, after notice posted on the Town's website, met in a televised meeting, reviewed the

Application and made discussed the application and provided guidance to the Applicant regarding the criteria set forth in the Town's Zoning Code; and

WHEREAS, on October 27, 2016, the Planning & Zoning Board, at a duly noticed and televised quasi-judicial public hearing, after reviewing the Application and hearing from its professional staff, the Applicant, and members of the public, considered the requirements of the Town Zoning Code and the Application's consistency with the Town of Surfside's Comprehensive Plan and recommended the Application for approval with conditions by the Town Commission; and

NOW THEREFORE, BE IT RESOLVED BY THE PLANNING AND ZONING BOARD OF THE TOWN OF SURFSIDE, FLORIDA, APPLICABLE TO APPLICANT, ITS SUCCESSORS AND/OR ASSIGNS, AS FOLLOWS:

II. INCORPORATION OF RECITALS AND FINDINGS OF FACT.

- A. All recitals set forth above are incorporated into the body of this Resolution as if same were fully set forth herein.
- B. The Planning and Zoning Board finds that the proposed Site Plan is in compliance with the requirements and criteria set forth in the applicable Town Code and the Comprehensive Plan, and recommends to the Town Commission that the Site Plan be approved with conditions of approval as stated below.

II. <u>APPROVAL AND CONDITIONS OF APPROVAL.</u>

- A. The Applicant's request for approval of the site plan, consisting of 16 condominium units with a 105,277 square foot residential building on the east lot and a 45,535 square foot parking structure with a tennis court on the west lot is recommended to be granted with conditions.
- B. The following are also recommended to be included as conditions of approval:
 - 1. The underground utilities on the approved site plan shall be installed without alternatives. The Applicant shall demonstrate that the underground utilities will be accommodated in the configuration proposed prior to a foundation permit.
 - 2. The Applicant voluntarily proffers \$160,000 to the Town, to be payable prior to the issuance of the main building permit for the construction of the Project.
 - 3. All voluntary proffers and commitments made to the Town of Surfside pursuant to the Resolution, including but not limited to those described in these Conditions, shall be binding upon Applicant, its heirs, successors and assigns, and, as to payments, shall be due and payable, or in the event of an action, shall be performed, in strict compliance with the manner and within the time

frames set forth in these Conditions and any change in ownership, or modification of the site plan or design, whether substantial or minor in nature, shall not excuse the performance or the payments, all of which are part of the Conditions subject to which the Applicant's request for site plan approval were granted.

- 4. Sand excavated seaward of the Coastal Construction Control Line shall be subject the ""Beach Sand Quality" regulations pursuant to Chapter 34, Division 2 of the Town's Code of Ordinances.
- 5. The Applicant, its successors and assigns shall comply with all Town laws, ordinances, and resolution at the time of approval of the site plan. In the event the Applicant obtains a building permit and the permit expires, it shall be required to comply with Section 14.55 entitled "Vacant lots or buildings" of the Town of Surfside Code, including but not limited to the posting of a bond to defray the cost the Town may incur if required to secure and maintain the site, if necessary, and as may be required by the Building Official.
- 6. The Applicant for this purpose shall provide a bond not to exceed five percent of the construction cost, as required by the Building Official. These funds shall be used to secure property and the construction site in the event construction is abandoned, or ceases prior to completion, or to repair public infrastructure damaged by construction and to maintain the site during abandonment.
- 7. A bond or equivalent amount of cash, in an amount not to exceed five percent of the construction cost, shall be posted to replace public property damaged during the construction of the project, pursuant to the terms of Section 14.30 of the Town Code. The final determination regarding what property shall be replaced will be in the reasonable determination of the Director of Public Works. The Director of Public Works and the Building Official shall determine the amount jointly. The bond or cash equivalent shall be posted prior to the issuance of any building permit. The bonding requirements of this condition and the immediately preceding condition may be satisfied by posting one bond that covers both conditions.
- 8. The Applicant shall maintain an interactive website during construction and provide for a maximum of 24 hour response complaint/response mechanism for nearby property owners. The website URL will be advertised by the Applicant to Town residents.
- 9. The Applicant shall conduct an audit of the construction costs at the conclusion of the construction and shall pay the difference in the building permit fee, if any, prior to Certificate of Occupancy.

- 10. The Applicant shall maintain all landscaping materials on site in good condition, replacing diseased, dying or dead plant material as necessary so as to present a healthy and orderly appearance at all times.
- 11. The Applicant agrees to design the project to be LEED silver certifiable.
- 12. The Applicant shall submit plans for the construction of an appropriate barrier between the construction site and adjoining properties in order to minimize blowing of sand and dust and construction debris. The Applicant shall comply with the regulations of the Code of the Town of Surfside relating to construction site operations including construction hours and fencing. The Applicant will use its good faith efforts to minimize vibration and noise during construction of the project. Applicant and/or its contractors will assign personnel during construction to minimize sand, dust and debris from vehicles entering Collins Avenue from the construction site.
- 13. Sixty days prior to submittal of its request for a demolition permit, Applicant shall submit a demolition plan to Town Manager and Town Building Official that meets all Federal, State, and local requirements and that recycles a minimum of eighty percent (80%) of the demolition material.
- 14. The Applicant shall provide a chain link construction fence with a windscreen, as required by the Town Code. The windscreen shall display a rendering of the project and be maintained in good condition throughout the construction process.
- 15. The Applicant shall meet all requirements of the Department of Public Works for the location and design of trash containers prior to the issuance of a building permit. All service roll gates shall be at least 15 feet high and shall be of a decorative design to enhance the aesthetics of the building.
- 16. The Applicant shall meet all requirements of the Department of Public Works and Miami-Dade County for storm drainage services.
- 17. The Applicant shall present evidence of a Construction Parking Plan for the provision of off-street parking outside of Town limits or on Applicant's property within the Town, for construction workers during the period of construction of the approved project prior to the issuance of a building permit. The Applicant and the Applicant's general contractor shall direct all workers not to park their vehicles in residential neighborhoods or lease parking spaces from Town residents or park in Town parking lots and Town parking metered spaces. The

Construction Parking Plan shall be reviewed and if found satisfactory and approved by the Town Manager prior to the issuance of a building permit.

- 18. The Applicant and the Applicant's contractors are responsible to enforce the Construction Parking Plan with all employees, contractors and subcontractors. The Applicant shall be fined five hundred dollars (\$500) for each parking ticket issued to construction workers for parking in residential neighborhoods or Town public parking while working on the construction site (limit of one fine per vehicle per day). The construction parking plan shall provide the following:
 - (a) The Applicant agrees that all contractor and subcontractor agreements applicable to this development shall include a separate clause prohibiting construction workers from parking on residential streets or public parking lots and that Applicant shall submit the proposed clause for the approval of the Town Manager or Town Manager Designee within 45 days of the effective date of this Resolution.
 - (b) Applicant shall provide monthly reports to the Town Manager of any problems or complaints with regard to workers parking their vehicles in residential neighborhoods; and
 - (c) If the Town Manager deems necessary, the Applicant shall provide more frequent reports and develop additional preventive measures to protect the residential neighborhoods.
- 19. Any change in ownership of the current property owner, up to and including the turnover of ownership to the condominium association, greater than twenty percent (20%) shall be fully disclosed in writing to the Town Manager and Town Attorney immediately upon said change occurring. Any change of ownership of the project shall not extend or modify any of the dates for payment or performance included in this Resolution or in any related agreements referenced in this Resolution nor shall any change of ownership modify or excuse or extend any of the payment obligations contained in this Resolution. All payment obligations and performance obligations of any kind set forth in this Resolution and in these Conditions are binding on the Applicant, its heirs, successors and assigns.
- 20. The Applicant shall obtain a certificate of occupancy and certificate of use from the Town once compliance with all terms and conditions of this Development Order are met. The certificate of occupancy and certificate of use shall be

subject to cancellation upon violation of any of the Conditions, in accordance with the law.

- 21. The Applicant will provide a perpetual, irrevocable easement in favor of the public encumbering the eastern area of the Property, including the area commonly referred to as the "hardpack" with public access up to the Erosion Control Line which includes the beach walking path and the dune ("the "Easement"). The Easement shall be executed by the Applicant prior to the Town Commission approval of the Application and held in escrow by Bilzen Sumberg Baena Price & Axelrod, LLP. Upon the Applicant's election to proceed under the approval of the Application, the Easement shall be released from escrow and recorded by the Applicant in the Public Records of Miami-Dade County.
- 22. The applicant shall provide a Unity of Title in a form acceptable to the Town Attorney for all parcels included in the site plan to the Town prior to the issuance of the first building permit.
- 23. The Applicant shall provide water/sewer fees to the Town of Surfside in the amount prescribed in Town Code Section 78-83 and calculated using all fixtures in the buildings. Said fee shall be paid at the issuance of a Building Permit and there shall be no offset for existing fixtures if such offset is prohibited by law. The Applicant shall ensure the Town's water/sewer infrastructure is ready to receive the approved utility connections referenced in Condition 1 above. At the option of the Town, the Town may allow the Applicant to construct improvements to the Town water/sewer infrastructure and provide a partial credit to the Applicant on the basis of one-half the reasonable cost of improvements.
- 24. The Applicant shall provide the Town with a detailed schedule for the construction of the project (the "Construction Schedule") within sixty (60) days of approval of the Application by the Town Commission. Any modification shall be submitted in the same manner.
- IV. <u>SEVERABILITY CLAUSE.</u> In the event any portion or section of this Resolution is determined to be invalid, illegal or unconstitutional by a court or agency of competent jurisdiction, such decision shall in no way affect the remaining portions of this Resolution, which shall remain full force and effect.
- V. **EFFECTIVE DATE.** This Resolution shall become effective upon adoption.

PASSED AND ADOPTED this _____ day of _____, 2016

Motion by Planning and Zoning Board Member _____,

Second by Planning and Zoning Board Member ______.

FINAL VOTE ADOPTION:

Member Peter Glynn	
Member Richard Iacobacci	
Member Brian Roller	
Vice Chair Judith Frankel	,
Chair Lindsay Lecour	

Lindsay Lecour, Chair

ATTEST:

Sandra Novoa, MMC Town Clerk

APPROVED AS TO FORM AND LEGAL SUFFICICENCY FOR THE TOWN OF SURFSIDE ONLY:

jinda Miller

Linda Miller, Town Attorney

Exhibit "A"

Legal Description

LEGAL DESCRIPTION:

Lots 3 and 4 in Block 1A of "2nd Amended Plat of Normandy Beach" according to the plat thereof as recorded in Plat Book 16 at Page 44 of the Public Records of Mlami-Dade County, Florida.

AND

•

.

A parcel of land lying East of Block 1—A, "2nd Amended Plat of Normandy Beach" according to the Plat thereof as recorded in Plat Book 16 at Page 44 of the Public Records of Mlami—Dade County, Florida; and lying West of the Erosion Control Line as shown on establishment of EROSION CONTROL LiNE, according to the plat thereof, as recorded in Plat Book 105, Page 62, of said Public Records, and Lying South of the Easterly extension of the North line of Lot 3 of said Block 1—A; and lying Northerly of the Easterly extension of the South line of Lot 4 of said Block 1—A.

AND

Lots 13, 14 and 15, LESS the East 10 feet thereof, Block 2, SECOND AMENDED PLAT OF NORMANDY BEACH, according to the Plat thereof, recorded in Plat Book 16, Page 44, of the Public Records of Miami-Dade County, Florida.

AND

Lot 4, Block 2, SECOND AMENDED PLAT OF NORMANDY BEACH, according to the Plat thereof, recorded in Plat Book 16, Page 44, of the Public Records of Miami-Dade County, Florida.

SITE PLAN PACKAGE

· •



MEMORANDUM

То:	Planning and Zoning Board
From:	Commissioner Daniel Gielchinsky
CC:	Guillermo Olmedillo, Town Manager Linda Miller, Town Attorney Sarah Sinatra Gould, AICP, Town Planner
Date:	October 27, 2016
Re:	Budget Approval for Planning & Zoning Board Resolution No. 2016-Z-01 – Streetscape

Discussion: On April 12, 2016, the Commission voted favorably with respect to the Planning & Zoning Board's Resolution No. 2016-Z-01 – Streetscape. I have attached a copy of this Resolution for your reference.

Through our budget process, the Town Commission has approved the P&Z's use of funds in the amount of \$30,000 to address the streetscape issues. There was a sizable turnout at the last Commission meeting to support this project in light of the recent storm-related and other power outages.

Please proceed with this initiative in the manner proposed by the Planning & Zoning Board Streetscape Resolution.



TOWN OF SURFSIDE Commission Communication

Agenda Item #	9G
Agenda Date:	April 12, 2016
From:	Guillermo Olmedillo, Town Manager
Subject:	Planning and Zoning Board Resolution No. 2016-Z-01 - Streetscape

Background: The Planning and Zoning Board during the March 31, 2016 meeting passed Resolution No. 2016-Z-01 which discusses the need for the consultation and study related to a more pedestrian friendly streetscape in the Town of Surfside to explore the following ideas: 1) one way streets to calm and slow traffic, 2) adding sidewalks to improve walkability throughout the community, 3) creating a tree shade canopy over sidewalk, 4) undergrounding utilities, 5) improving the aesthetics and safety for the Town's neighborhoods, and 6) wayfinding through signage. The Resolution directed the Town Clerk to include a copy of Resolution No. 2016-Z-01 in the April 12, 2016 Town Commission Agenda.

Analysis: The Town of Surfside Planning and Zoning Board recommended the Town Commission consider creating a more cohesive pedestrian friendly experience throughout the Town to benefit the health, safety and wellbeing of the Surfside community. The attached Resolution recommends that the Town of Surfside Commission appropriate resources from the General Fund to the Planning and Zoning Board as requested to provide for the consultation and study related to a more pedestrian friendly streetscape in the Town of Surfside.

Section 90-15(8) of the Town of Surfside Code of Ordinances provides that the Town Commission may authorize the expenditure by the Planning and Zoning Board of such funds as the Town Commission may deem necessary to perform the requirements of Chapter 90 "Zoning" of the Town of Surfside Code of Ordinances. The Town Commission may appropriate from the general fund as set up in the annual budget and such sums as it may from time to time authorize the board to expend. The Planning and Zoning Board may not incur indebtedness without prior Town Commission approval.

Recommendation: Staff recommends the Town Commission considers Resolution No. 2016-Z-01.

TOWN OF SURFSIDE PLANNING AND ZONING BOARD RESOLUTION NO. 16-Z- 01

A RESOLUTION OF THE TOWN OF SURFSIDE. FLORIDA PLANNING AND ZONING **BOARD:** RECOMMENDING TO THE TOWN OF SURFSIDE **COMMISSION PURSUANT TO SECTION 90-15(8) OF THE** TOWN OF SURFSIDE CODE OF ORDINANCES TO APPROPRIATE RESOURCES FROM THE GENERAL FUND TO THE PLANNING AND ZONING BOARD AS **REQUESTED TO PROVIDE FOR THE CONSULTATION** AND STUDY RELATED TO A PEDESTRIAN FRIENDLY STREETSCAPE; DIRECTING THE TOWN CLERK TO INCLUDE A COPY OF THIS RESOLUTION IN THE APRIL 12, 2016 TOWN COMMISSION AGENDA; PROVIDING FOR RECOMMENDATION OF APPROVAL; PROVIDING FOR AN EFFECTIVE DATE.

WHEREAS, the Town of Surfside Planning and Zoning Board has recommended the Town Commission consider creating a more cohesive pedestrian friendly experience throughout the Town to benefit the health, safety and wellbeing of the Surfside community; and

WHEREAS, the Town of Surfside Planning and Zoning Board is requesting resources for consultation and study with an urban planner and/or other experts on how to develop a more pedestrian friendly streetscape, to explore the following ideas: 1) one way streets to calm and slow traffic, 2) adding sidewalks to improve walkability throughout the community, 3) creating a tree shade canopy over sidewalks, 4) undergrounding utilities, 5) improving the aesthetics and safety for the Town's neighborhoods, and 6) wayfinding through signage; and

WHEREAS, the Planning and Zoning Board requires funding and resources for the consultation and study of a more pedestrian friendly streetscape; and

WHEREAS, Section 90-15(8) of the Town of Surfside Code of Ordinances provides that the Town Commission may authorize the expenditure by the Planning and Zoning Board of such funds as the Town Commission may deem necessary to perform the requirements of Chapter 90 "Zoning" of the Town of Surfside Code of Ordinances. The Town Commission may appropriate from the general fund as set up in the annual budget and such sums as it may from time to time authorize the Board to expend. The Board may not incur indebtedness without prior Commission approval; and

WHEREAS, the Planning and Zoning Board recommends the Town of Surfside Commission supports the Planning and Zoning Board through appropriating funds from the general fund for consultants, studies, and other information and expertise as needed to develop local planning and zoning solutions to develop a more pedestrian friendly streetscape.

NOW THEREFORE, BE IT RESOLVED BY THE PLANNING AND ZONING BOARD OF THE TOWN OF SURFSIDE, FLORIDA, AS FOLLOWS: Section 1. <u>Recitals.</u> That the above and foregoing recitals are true and correct and are incorporated herein by reference.

Section 2. Urging the Town of Surfside Commission to Appropriate Resources to the Planning and Zoning Board for the Study and Consultation on a Pedestrian Friendly Streetscape. The Planning and Zoning Board recommends to the Town of Surfside Commission pursuant to Section 90-15(8) of the Town of Surfside Code to appropriate resources from the General Fund to the Planning and Zoning Board as requested to provide for the consultation and study related to a more pedestrian friendly streetscape in the Town of Surfside, exploring the following ideas: 1) one way streets to calm and slow traffic, 2) adding sidewalks to improve walkability throughout the community, 3) creating a tree shade canopy over sidewalk, 4) undergrounding utilities, 5) improving the aesthetics and safety for the Town's neighborhoods, and 6) wayfinding through signage.

Section 3. <u>Approval.</u> The Planning and Zoning Board recommends approval of this Resolution.

Section 4. Direction to the Town Clerk. The Town Clerk is hereby directed to include a copy of this Resolution in the April 12, 2016 Town Commission Agenda.

Section 5. Effective Date. This Resolution shall become effective immediately upon adoption.

PASSED AND ADOPTED this 31st day of March, 2016

Motion by Planning and Zoning Board Member _______, Second by Planning and Zoning Board Member ________,

FINAL VOTE ADOPTION

Member, Armando Castellanos Member, Peter Glynn Member, Moshe Rubenstein Vice Chair, Jacob Kligman Chair, Lindsay Lecour

Lecour, Chair

EST:

Sandra Noyoa, MMC Town Clerk

APPROVED AS TO FORM AND LEGAL SUFFICIENCY FOR THE TOWN OF SURFSIDE ONLY:

G

Linda Miller, Town Attorney

Page 223



Town of Surfside Planning and Zoning Board Communication

Agenda Date:	October 27, 2016
Subject:	Require noticing of demolition of houses
From:	Sarah Sinatra Gould, AICP, Town Planner

Background: The Planning and Zoning Board requested staff to research a code amendment requiring the noticing of neighboring properties when a property is proposed to be demolished. Staff researched numerous codes but we have not found an example of this type of noticing. If the Planning and Zoning Board wanted to require mailed notices, staff needs direction on the following:

- 1. Would the notices be to the adjacent property owners (front sides and rear) or to a certain radius (300 feet surrounding the property)?
- 2. Would the notices be required to be sent prior to Design Review Board or prior to a demolition permit? If it is prior to Design Review Board, is the intent for the public to speak on the proposed design?
- 3. Would this be for full demolitions only or are partial demolitions also included?

RHIQ Sarah Sinatra Gould, AICP, Town Planner Guillermo Olmedillo, Town Manager

ITEM	OUTCOME	NEXT STEPS	IN CONTRACT OR WORK	TENTATIVE	COMPLETE
	FUTUF	FUTURE PZ DISCUSSION ITEMS	AUTHORIZATION		
Setback for parapet	Prepare ordinance to require	Draft code		November PZ	
above 30 feet on single family homes	additional setback	amendment			
Requiring noticing for	Research option and place on			October PZ	
demolition of houses	agenda for discussion				
Roof Pitch of Single	Modify ordinance to include roof	Draft code		November PZ	
Family	pitch above top of the truss as an architectural feature	amendment			
Requiring larger	Discussion item for PZ from the			Future (November	
sidewalks on east side	Town Commission to require			or December	
of Collins	setback of walls and fences on			depending on	
Air Elow on Corridor				Entrico (Novombor	
				or December	
				depending on	
				items on agenda)	
Impact fee discussion				November PZ	
Give a foot, get a foot	Place on agenda for discussion on			Future PZ	
relating Sea Level Rise	referendum				
- Flat Roof vs.					
Pitch roof					
Ways to increase pervious area of lots	Place on PZ agenda for discussion. Provide PZ with current standards			December PZ	

Canopy tive/ Single \$8,000 budgeted in the FY 2014- 2015 budget for the tree canopy V district 2015 budget for the tree canopy es & Hedges in ront of single Modify ordinance y residences Modify ordinance for additional side setback age side setback Modify ordinance for additional side setbacks on upper floors for single family homes suring height Place on agenda for discussion relating to sea level rise. Staff confirmed height was measured from the crown to the top of the structure in the 2004 Code as well. Illte dishes Further review by staff dential or Prepare ordinance regulating wind turbines including hurricane precautions, noise regulations, insurance considerations ne regulations Require green walls adjacent to alleys and other buildings that abut public right of ways				and possible		
Canopy tive/Single S3.000 budget for the tree canopy analyzing: budget for surver of single Convirting convert of single es & Hedges in ront of single Modify ordinance modify ordinance for additional side projects. Preparing budget for additional projects. November PZ age side setback Modify ordinance for additional side projects. Preparing projects. November PZ age side setback Modify ordinance for additional side projects. Preparing projects. November PZ age side setback Modify ordinance for additional side projects. Preparing projects. November PZ age side setback Modify ordinance for additional side projects. Preparing projects. November PZ age side setback Modify ordinance for additional side projects. Preparing projects. November PZ sting Flanup homes Include in future relating to sea level rise. Staff Include in future budget November PZ This would require a referendum. Include in future proprate report In contract Future PZ Inter fewiew by staff prepare ordinance regulating wind projecta. In contract Future PZ Prepare ordinance regulating wind project and other building sthat abut In contract Future PZ Prepare ordinance regulations, proceautions, noise regulations, and possible In contract Future PZ Prepare ordinance regula				for discussion	public right of ways	
Sa,000 budgeted in the FY 2014- Town Manager titve/Single 2015 budget for the tree canopy analyzing vg district analyzing analyzing strape master Vould need inclusion in the vg district anditional additional es& Hedges in Modify ordinance Discussion on nedge height in oront of single Modify ordinance for additional side Preparing November PZ age side setback Modify ordinance for additional side Preparing November PZ age side setback son upper floors for single reparbics on Include in future Include in future relating to sea level rise. Staff budget budget Include in future Include in future rerown of the relating to sea level rise. Staff budget Include in future Incontract Future PZ turber review by staff prepare report ror discussion In contract Future PZ tential or Further review by staff prepare report In contract Future PZ annendment annendment In contract Future PZ In ture PZ insurance consi				prepare report	alleys and other buildings that abut	
Canopy trive/Single S3,000 budget for the tree canopy analyzing budget for the tree canopy would need inclusion in the budget for additional additional additional projects. November PZ height height projects. es & Hedges in round of single by residences Modify ordinance for additional side setbacks on upper floors for single rebacks on upper floors for single rebacks on upper floors for single rebacks on upper floors for single setbacks on upper floors for single rebacks on upper floors for single rebacks on upper floors for single relating to sea level rise. Staff confirmed height was measured from the crown to the top of the structure in the 2004 Code as well. This would require a referendum. Include in future hudget for discussion and possible code amendment In contract Future PZ Jantal or mercial wind prepare ordinance regulating insurance considerations, insurance considerations, Draft code amendment In contract Future PZ		Future PZ	In contract	Research and	green walls adjacent	Green walls
Canopy S3.000 budget for the tree canopy analyzing. visitict 2015 budget for the tree canopy analyzing. visitict analyzing. would need strape master analyzing. would need visitict analyzing. would need strape master analyzing. would need visitict analyzing. would need budget for analyzing. would need visitict malyzing. would need budget for analyzing. would need visitict malyzing. would need budget for analyzing. would need projects. Discussion on nte projects. Discussion on hedge height in yresidesetback Modify ordinance for additional side graphics on setback Modify ordinance for discussion Include in future reductions in 2 nd reductions in 2 nd November PZ suring height Place on agenda for discussion Include in future Nouget for suring height Place on agenda for discussion Include in future					insurance considerations	
Canopy S3,000 budget for the tree canopy analyzing. vistrict 2015 budget for the tree canopy analyzing. vistrict analyzing. would need vistrict inclusion in the budget for stscape master Modify ordinance budget for se Hedges in Modify ordinance for additional side projects. age side setback Modify ordinance for additional side projects. sage side setback Modify ordinance for additional side projects. sage side setback Modify ordinance for additional side projects. sage side setback Modify ordinance for additional side projects. sage side setback Modify ordinance for additional side projects. sage side setback Modify ordinance for additional side projects. sage side setback Modify ordinance for additional side graphics on sage side setback Modify ordinance for additional side projects. sage side setback Modify ordinance for additional side projects. sage side setback Modify ordinance for additional side projects. sage side setback Include in future <td< td=""><td></td><td></td><td></td><td></td><td>precautions, noise regulations,</td><td>turbine regulations</td></td<>					precautions, noise regulations,	turbine regulations
Canopy S8,000 budget for the tree canopy analyzing. titve/Single 2015 budget for the tree canopy analyzing. w district analyzing. analyzing. tscape master 2015 budget for the tree canopy would need stscape master budget for analyzing. stscape master Modify ordinance budget for additional projects. November PZ setBack Modify ordinance for additional side projects. November PZ yresidences Modify ordinance for additional side projects. November PZ sing setback on upper floors for single graphics on Include in future yresidences relating to sea level rise. Staff Include in future Include in future corwn of the relating to sea level rise. Staff budget budget Include in future crown of the structure in the 2004 Code as well. Include in future Include in contract Future PZ title dishes Further review by staff prepare report In contract Future PZ amendment amendment amendment In contract Future PZ				amendment	turbines including hurricane	commercial wind
Canopy S8.000 budget for the tree canopy analyzing. y district analyzing. analyzing. y district analyzing. would need y district analyzing. would need strape master would need inclusion in the budget for budget for additional es & Hedges in Modify ordinance Discussion on projects budget for the tree canopy additional ge side setback Modify ordinance for additional side Preparing ges ide setback Modify ordinance for additional side Preparing strape side setback Modify ordicts tor single reductions in 2 nd foor relating to sea level rise. Staff Include in future relating to sea level rise. Staff nould require a referendum. Include in future trow of the confirmed height was measured include a sweld include a sweld trow of the foor in contract Future PZ trow the crown to the top of the prepare report prepare report prepare report this would require a referendum. in contract Future PZ prepare		Future PZ	In contract	Draft code	Prepare ordinance regulating wind	Residential or
Canopy S8,000 budgeted in the FY 2014- strape master Town Manager analyzing. V district tscape master 2015 budget for the tree canopy presidences analyzing. would need inclusion in the budget for additional projects. November PZ es & Hedges in ront of single Modify ordinance Discussion on the dge height in the front November PZ age side setback sing Modify ordinance for additional side setbacks on upper floors for single from family homes Discussion reductions in 2 nd November PZ suring height crown of the structure in the 2004 Code as well. Place on agenda for discussion front the 2004 Code as well. Include in future budget from the crown to the top of the structure in the 2004 Code as well. November PZ This would require a referendum. Further review by staff Research and projecusion and possible code In contract Future PZ				amendment		
Canopy S3,000 budgeted in the FY 2014- budget for the tree canopy Town Manager would need inclusion in the budget for additional projects. Town Manager would need budget for additional projects. es & Hedges in ront of single Modify ordinance for additional side setbacks on upper floors for single setbacks on upper floors for single for Preparing reductions in 2nd the front November PZ suring height rort of the suring height Place on agenda for discussion from the crown to the top of the structure in the 2004 Code as well. Include in future budget report for discussion Incontract Future PZ Ihe dishes Further review by staff prepare report and possible In contract Future PZ				code		
Canopy S8,000 budgeted in the FY 2014- budget for the tree canopy Town Manager would need inclusion in the budget for additional projects. Town Manager anlyzing. es & Hedges in tront of single Modify ordinance for additional side setbacks on upper floors for single setbacks on upper floors for single reductions in z nd family homes Discussion on hedge height in the front November PZ suring height crown of the structure in the 2004 Code as well. Preparing budget for discussion Include in future budget reductions in z nd floor In contract Future PZ lite dishes Further review by staff for discussion Research and propare report for discussion In contract Future PZ				and possible		
Canopy S8,000 budgeted in the FY 2014- Town Manager vitive/Single 2015 budget for the tree canopy analyzing. y district analyzing. would need tive/Single 2015 budget for the tree canopy would need y district analyzing. would need inclusion in the budget for additional projects. Discussion on budget for age side setback Modify ordinance for additional side Preparing ges side setback Modify ordinance for single projects. November PZ foor family homes foor foor include in future crown of the relating to sea level rise. Staff budget hudget judget crown of the relating to sea level rise. Staff budget judget judget crown of the relating to sea well. include in future judget judget crown of the structure in the 2004 Code as well. include in future judget judget the dishes Further review by staff kesarch and in contract Future PZ line outper foor				for discussion		
Canopy titve/Single \$8,000 budget for the tree canopy analyzing. analyzing. Would need inclusion in the budget for additional projects. analyzing. Would need inclusion in the budget for additional projects. es & Hedges in vresidences Modify ordinance for additional sing Modify ordinance for additional side setback Discussion on hedge height in the front November PZ age side setback Modify ordinance for additional side family homes Preparing reaphics on family homes November PZ suring height confirmed height was measured from the crown to the top of the structure in the 2004 Code as well. Include in future budget Incontract Future PZ This would require a referendum. Research and In contract Future PZ				prepare report		
Canopy \$8,000 budgeted in the FY 2014- industrict Town Manager analyzing. Would need inclusion in the budget for additional projects. analyzing. Would need inclusion in the budget for additional projects. es & Hedges in ront of single Modify ordinance for additional side setback Discussion on the front suring height November PZ suring height reating to sea level rise. Staff confirmed height was measured from the crown to the top of the structure in the 2004 Code as well. Include in future budget reactions in 2 nd foor November PZ Include in future structure in the 2004 Code as well. Include a referendum. Include a referendum.		Future PZ	In contract	Research and	Further review by staff	Satellite dishes
Canopy Itive/Single S8,000 budgeted in the FY 2014- analyzing. Town Manager analyzing. V district 2015 budget for the tree canopy 2015 budget for the tree canopy analyzing. analyzing. Would need inclusion in the budget for additional projects. would need inclusion in the budget for additional projects. es & Hedges in Tornt of single y residences Modify ordinance for additional side setbacks on upper floors for single family homes Discussion hedge height in the front family homes November PZ suring height reductions in 2 nd Place on agenda for discussion floor Include in future budget from the crown to the top of the structure in the 2004 Code as well. Include in future budget Include in future budget					This would require a referendum.	
Canopy Itive/Single S8,000 budgeted in the FV 2014- 2015 budget for the tree canopy Town Manager analyzing. Would need Iv district 2015 budget for the tree canopy analyzing. Would need inclusion in the budget for additional es & Hedges in Modify ordinance budget for additional inclusion in the budget for additional es & Hedges in Modify ordinance Discussion on the front November PZ ge side setback Modify ordinance for additional side setbacks on upper floors for single family homes Preparing reductions in 2 nd November PZ suring height Place on agenda for discussion relating to sea level rise. Staff Include in future budget Include in future or firmed height was measured from the crown to the top of the Include in future Include in future					structure in the 2004 Code as well.	
Canopy titve/Single\$3,000 budgeted in the FY 2014- analyzing.Town Manager analyzing.y district ty district2015 budget for the tree canopy under the tree canopyWould need inclusion in the budget for additional projects.es & Hedges in ront of single ly residencesModify ordinance for additional side setbacks on upper floors for single family homesDiscussion on hedge height in the frontNovember PZsuring height relating to sea level rise. Staff confirmed height was measuredInclude in future budgetInclude in future four					from the crown to the top of the	
Canopy titve/Single\$8,000 budgeted in the FY 2014- 2015 budget for the tree canopy adaptionTown Manager analyzing.IV district tscape master2015 budget for the tree canopy would need inclusion in the budget for additional projects.Would need inclusion in the budget for additional projects.es & Hedges in ront of single ly residencesModify ordinance for additional side setbacks on upper floors for single family homesDiscussion on hedge height in the frontNovember PZsuring height reductions in 2nd floorPlace on agenda for discussion hedge hight in clude in futureNovember PZvrown of thePlace on agenda for discussion relating to sea level rise. StaffInclude in future budgetInclude in future					confirmed height was measured	road
Canopy tive/ Single\$8,000 budgeted in the FY 2014- 2015 budget for the tree canopy analyzing.Town Manager analyzing.IV district etscape master2015 budget for the tree canopy would need inclusion in the budget for additional projects.Would need inclusion in the budget for additional projects.es & Hedges in ront of single wy residencesModify ordinance for additional side setbacks on upper floors for single family homesDiscussion on the front the frontNovember PZ movember PZsing singModify ordinance for additional side family homesPreparing reductions in 2nd floorNovember PZ movember PZsuring heightPlace on agenda for discussionInclude in futureInclude in future				budget	relating to sea level rise. Staff	from crown of the
Canopy tive/ Single\$8,000 budgeted in the FY 2014- 2015 budget for the tree canopy analyzing.Town Manager analyzing.IV district etscape master2015 budget for the tree canopy would need inclusion in the budget for additional projects.Would need inclusion in the budget for additional projects.es & Hedges in ront of single ly residencesModify ordinance for additional side setbacks on upper floors for single family homesDiscussion on the frontNovember PZ November PZsingStatacks on upper floors for single family homesPreparing reductions in 2ndNovember PZ floor				Include in future	Place on agenda for discussion	Measuring height
Canopy tive/ Single\$8,000 budgeted in the FY 2014- 2015 budget for the tree canopy aduget for the tree canopy would need inclusion in the budget for additional projects.Town Manager analyzing. Would need inclusion in the budget for additional projects.es & Hedges in ront of single ly residencesModify ordinance for additional side setbacks on upper floors for single family homesDiscussion on hedge height in the frontNovember PZ not efficient	sea level rise.			floor		
Canopy tive/ Single\$8,000 budgeted in the FY 2014- analyzing.Town Manager analyzing.IV district2015 budget for the tree canopy would need inclusion in the budget for additional projects.Would need inclusion in the budget for additional projects.es & Hedges in ront of singleModify ordinance for additional side setbackDiscussion on the frontNovember PZ November PZage side setback setbacks on upper floors for singlePreparing graphics onPreparing graphics onNovember PZ	of height and			reductions in 2 nd	family homes	
Canopy tive/ Single\$8,000 budgeted in the FY 2014- 2015 budget for the tree canopyTown Manager analyzing. Would need inclusion in the budget for additional projects.Town ManagerIV residencesModify ordinance for additional sidePreparingNovember PZ	full discussion			graphics on	setbacks on upper floors for single	/Massing
Canopy\$8,000 budgeted in the FY 2014- tive/ SingleTown Manager analyzing.Iv district2015 budget for the tree canopy inclusion in the budget for the tree canopyWould need inclusion in the budget for additional projects.es & Hedges in ront of singleModify ordinanceDiscussion on hedge height in the front	On hold until			Preparing	Modify ordinance for additional side	Average side setback
Canopy tive/ Single\$8,000 budgeted in the FY 2014- analyzing.Town ManagerIv district2015 budget for the tree canopy inclusion in the budget for the tree canopyWould need inclusion in the budget for additional projects.es & Hedges in ront of singleModify ordinanceDiscussion on hedge height in				the front		family residences
Canopy\$8,000 budgeted in the FY 2014- analyzing.Town Manageritive/ Single2015 budget for the tree canopy inclusion in the analyzing.analyzing. Would need budget for budget for additional projects.es & Hedges inModify ordinanceDiscussion on				hedge height in		the front of single
Canopy \$8,000 budgeted in the FY 2014- tive/ Single 2015 budget for the tree canopy ly district etscape master		November PZ		Discussion on	Modify ordinance	Fences & Hedges in
Canopy \$8,000 budgeted in the FY 2014- itive/ Single 2015 budget for the tree canopy ly district etscape master				projects.		
Canopy \$8,000 budgeted in the FY 2014- itive/ Single 2015 budget for the tree canopy ly district stscape master				additional		
\$8,000 budgeted in the FY 2014- 2015 budget for the tree canopy				budget for		plan
\$8,000 budgeted in the FY 2014- 2015 budget for the tree canopy				inclusion in the		Streetscape master
\$8,000 budgeted in the FY 2014- 2015 budget for the tree canopy				Would need		family district
\$8,000 budgeted in the FY 2014-				analyzing.	2015 budget for the tree canopy	Initiative/ Single
				Town Manager	\$8,000 budgeted in the FY 2014-	Tree Canopy

Yes	September PZ			Place update on PZ agenda.	Provide summary on construction hours and noise ordinance
Yes	September PZ		Addressed in Code	Require improved surface on frame	Carports
			amendment	monument and sign area	
			Drafted code	Modify sign definitions for	Sign Definitions
			COMPLETED		
agenda.					structures
Upcoming Commission		Building to prepare ordinance	Prepare ordinance for commission	Town Staff to prepare ordinance	Painting of commercial
Agenda					
Commission					
on				decorative rock or grass in between	
Placement			amendment	concrete and concrete slabs with	regulations
Waiting		In contract	Draft code	Modify code to allow stamped	Driveway material
Agenda					
Commission				from Commissioner Kligman	container screening
placement on			amendment	screen, vegetation, include pictures	and recycling
Waiting		In contract	Draft code	Screening for containers, green	Commercial waste
		JENDA	ON FUTURE COMMISSION AGENDA	ON FUT	
		AGENDA	ON UPCOMING COMMISSION AGENDA	ON UPCOI	
					a streetscape plan
					residential to support
					way streets in
					referendum on one-
				update of undergrounding	Commission for a
				In budget to perform analysis for	Request to
					ections
				Town Manager will analyze	Final Zoning
			code amendment		
		-			

	CONTINUSION				
	Comminist				
		annrovod	work on draft		
COMPLETE	July Commission	Work Authorization -	Staff beginning to	Discussed at Joint Meeting	Sign/awning code
	safety concerns				
	Police Chief cited	research			
COMPLETE	No change.	Police and Building to	Staff will research	Open Bay Drive off 96th Street	Bay Drive & 96 th Street
			discussion	colors/criteria should be included	
	structures.		agenda for	palette is appropriate and what	
	repainting of		Planning and Zoning	Zoning Board to determine if a color	Palette
Complete	Replaced with	In contract	Place on future	Discussion with the Planning &	Downtown Color
			required in code.		
review			lighting already		
prepare			necessary. Turtle		
Town Staff to	Turtle Lighting	COMPLETE	No ordinance	Town Staff to prepare review	Turtle Lighting
	2 nd reading				
	Commission for				
	Juiy r z			שלאווכות וונס נווכ ומוומ	
	1kr D7		C	hand out otal taomica	
	for 1 [#] reading.		PZ agenda	Zoning Board to provide a cap for	
Complete	July Commission	In contract	Ordinance on July	Discussion with the Planning &	Parking Trust Fund
				colors/criteria should be included	
			discussion	family homes and what	
	PZ/Commission.		agenda for	palette is appropriate for single	
	Meeting with		Planning and Zoning	Zoning Board to determine if a color	Colors
Complete	Will add to Joint	In contract	Place on future	Discussion with the Planning &	Single Family Paint
		NOVEMBER			
Compress	Commission			Unding Contract Control of	
Complete	January	Work authorization to	Droporo codo	Study corridor botwoon Colling 8.	Corridor Analycic
Agenda					DRB submittals
Commission			amendment	DRB	licensed architect for
May			Draft code	Reviewing entire section relating to	Add requirement for
					update
Yes	September PZ				Workforce housing

			would be too short.		
			where the driveway		
			permitted in cases		
	necessary		planter is only	landscaping.	
	modification		determined that	sufficient versus requiring	of converted garage
Yes	No further	In contract	Reviewed code and	Determine if landscaping planter is	Landscaping in front
reading					
for first					
Commission			for commission	Zoning Board	requirement per story
November	June PZ	In contract	Prepare ordinance	Discussion with the Planning &	10% window opening
				garage doors	
			amendment	requirement for two separate	clarification
COMPLETE	November PZ	In contract	Draft code	Modify code to remove	Garage door
				frontage modifications	
				reviewing stepbacks as part of wall	district
				and Zoning Board currently	stepbacks in the H120
	N/A			No action necessary since Planning	Pyramiding effects of
				other communities are doing	
				new multi family, research what	
			amendment	charging stations requiring them in	regulations
COMPLETE	December PZ	In contract	Draft code	Prepare ordinance regulating car	Car charging station
			amendment	panels	regulations
COMPLETE	March PZ	In contract	Draft code	Prepare ordinance regulating solar	Solar panel
					the H120 district
			needed		flood elevation for
COMPLETE	N/A		No further action	No change	Interpretation of base
budget					
to FY2015			amendment		
modification			possible code		
program			discussion and	ROW	
Added a			prepare report for	street trees, what can be planted in	residential projects
COMPLETE	March PZ	In contract	Research and	Discuss increasing canopy in town,	As built reviews for

			Sheds
	and add landscape requirements.	square footage, but reduce height	Modify ordinance to increase
		amendment	Draft code
			In contract
		March meeting.	Discussed at
May	May. PZ in	1st reading in	Commission